
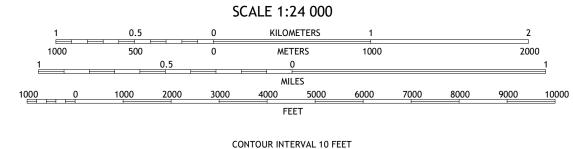


Produced by the United States Geological Survey



EE

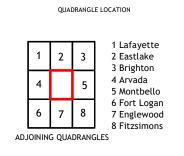
Grid Zone Designati 13S



NORTH AMERICAN VERTICAL DATUM OF 1988

This map was produced to conform with the

National Geospatial Program US Topo Product Standard.



COLORADO