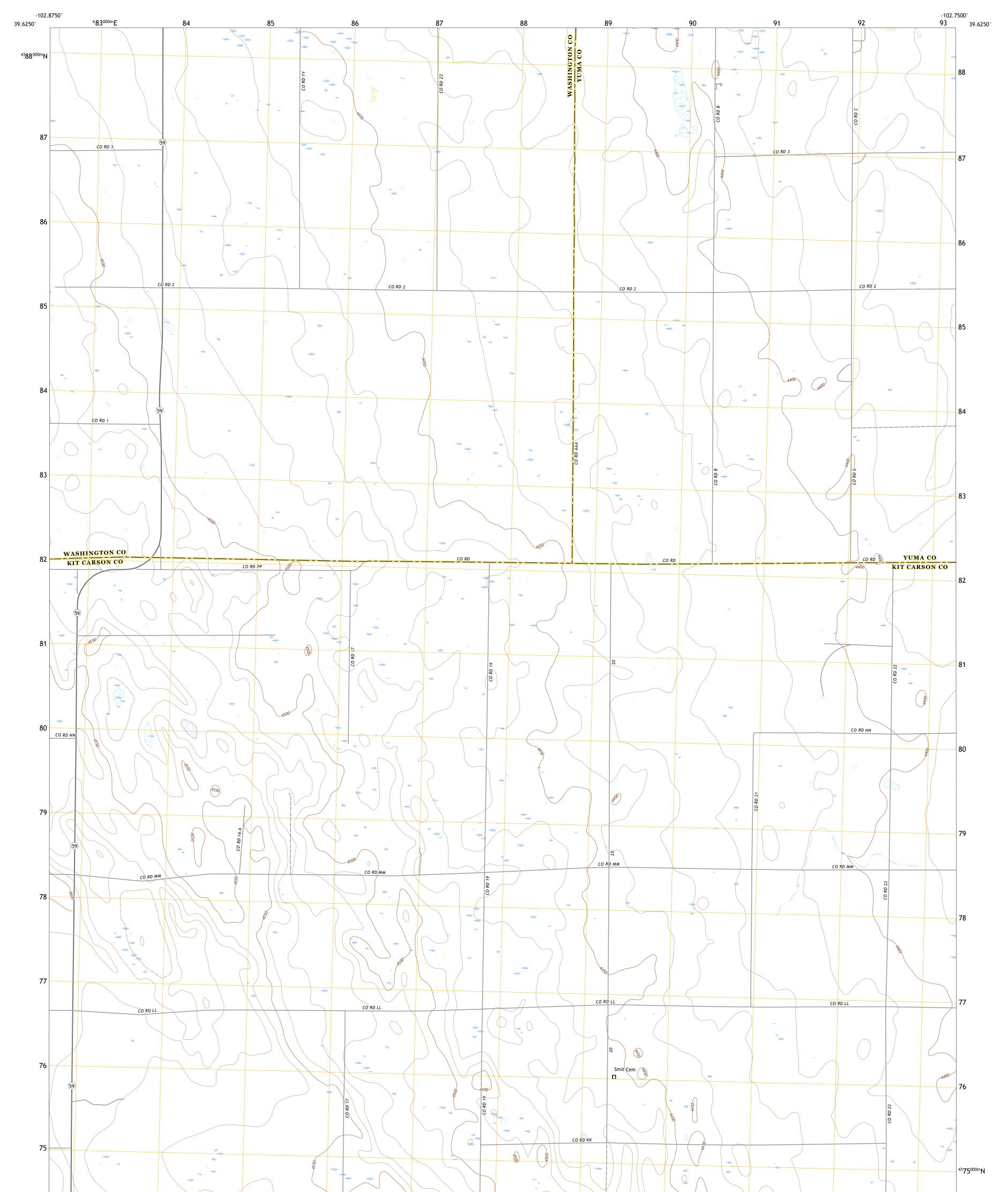



U.S. DEPARTMENT OF THE INTERIOR U.S. GEOLOGICAL SURVEY









Produced by the United States Geological Survey North American Datum of 1983 (NAD83) World Geodetic System of 1984 (WGS84). Projection and 1 000-meter grid:Universal Transverse Mercator, Zone 13S This map is not a legal document. Boundaries may be generalized for this map scale. Private lands within government reservations may not be shown. Obtain permission before entering private lands.

 Imagery......NAIP, August 2017 - October 2017

 Roads......U.S.
 Bureau, 2016

 Names......GNIS, 1978 - 2016

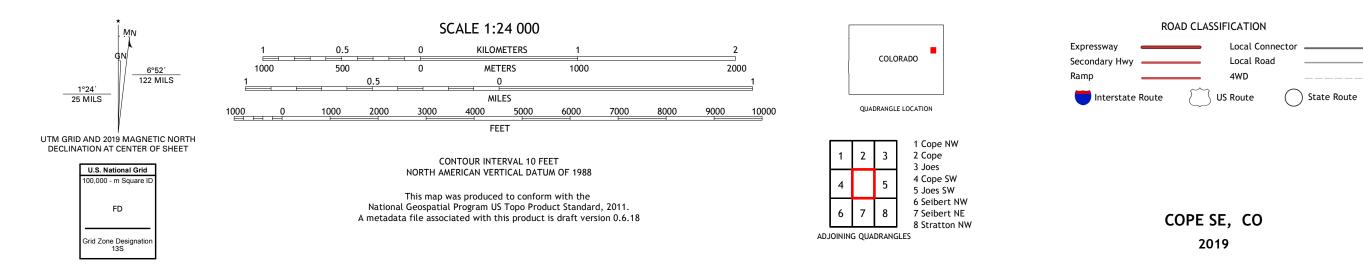
 Hydrography.....National Hydrography Dataset, 2002 - 2018

 Contours.....National Elevation Dataset, 2007

 Boundaries.....Multiple sources; see metadata file 2017 - 2018

 Public Land Survey System......BLM, 2018

 Wetlands.....FWS National Wetlands Inventory 1975



NSN. 7 6 4 3 0 1 6 3 5 8 6 4 9 NGA REF NO. US GSX24K10032