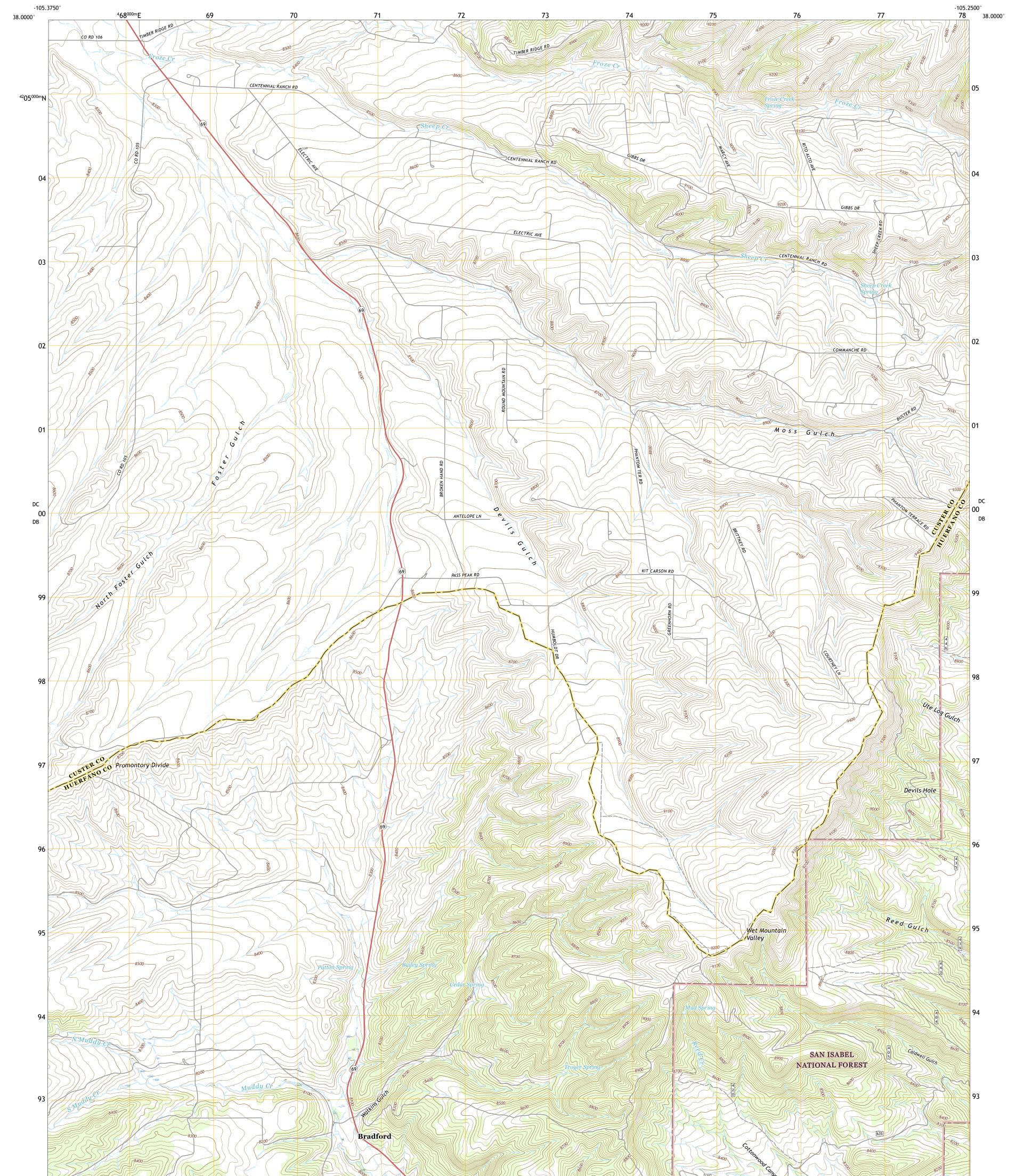


U.S. DEPARTMENT OF THE INTERIOR U.S. GEOLOGICAL SURVEY



USEST SEPARCE USEST SEPARCE

DEVILS GULCH QUADRANGLE COLORADO 7.5-MINUTE SERIES




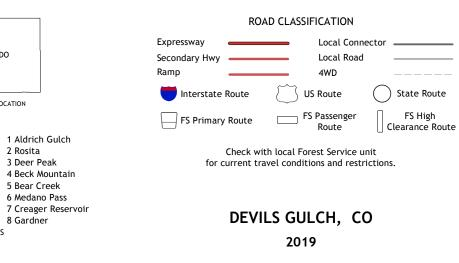


Produced by the United States Geological Survey North American Datum of 1983 (NAD83) World Geodetic System of 1984 (WGS84). Projection and 1 000-meter grid:Universal Transverse Mercator, Zone 13S This map is not a legal document. Boundaries may be generalized for this map scale. Private lands within government reservations may not be shown. Obtain permission before entering private lands.NAIP, September 2017 - January 2018 Imagery... Roads.....

Names......GNIS, 1978 - 2018 Hydrography.....GNIS, 1978 - 2018 Contours.....National Hydrography Dataset, 2004 - 2018 Contours.....Multiple sources; see metadata file 2017 - 2018 Public Land Survey System......BLM, 2018 Wetlands......BLM, 2011

_____0°12′ 4 MILS





2 Rosita

3 Deer Peak

5 Bear Creek

8 Gardner

6 Medano Pass

NSN. 7 6 4 3 0 1 6 3 5 8 7 3 1 NGA REF NO. US GSX24 K 1 2 0 9 5