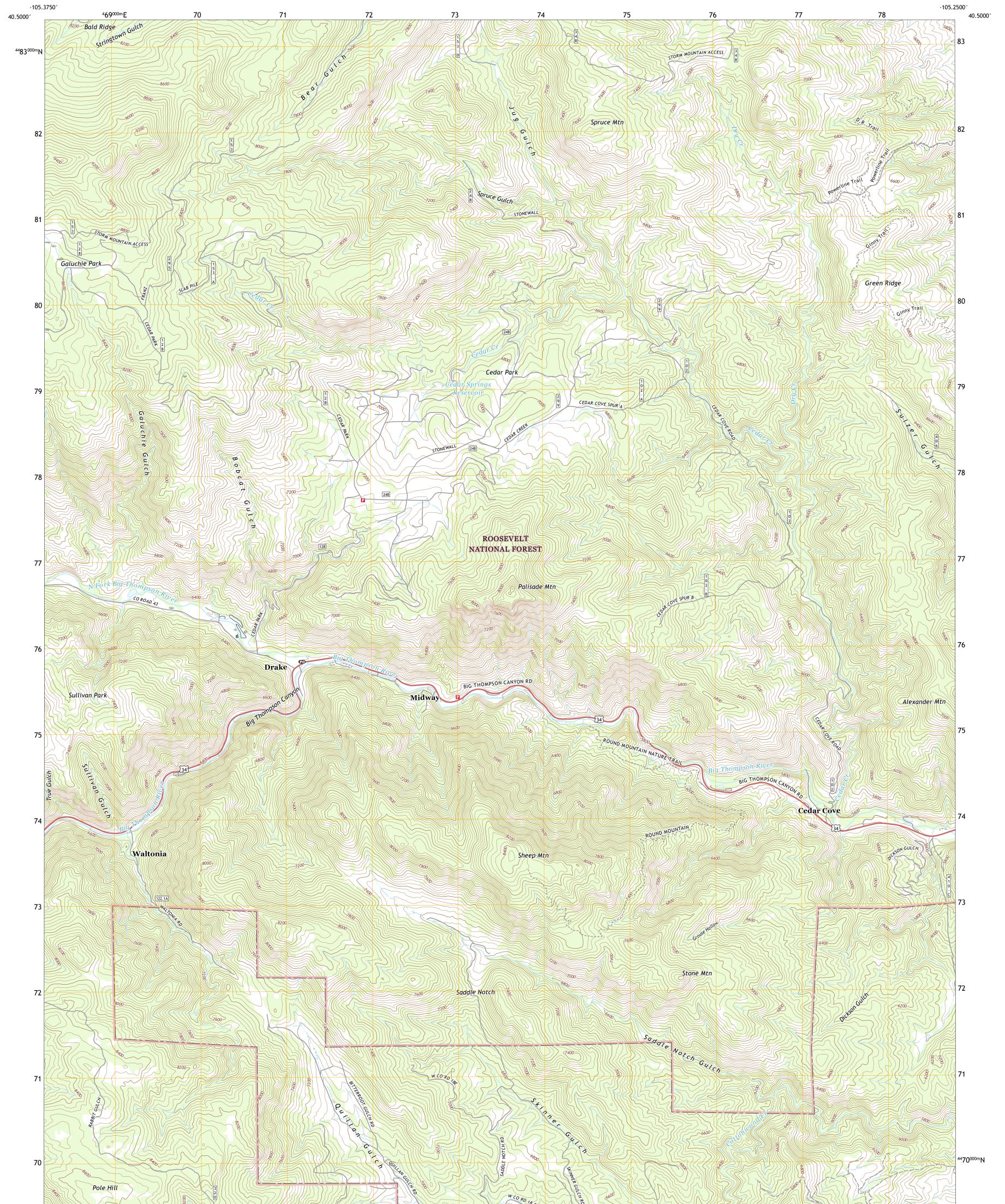


U.S. DEPARTMENT OF THE INTERIOR U.S. GEOLOGICAL SURVEY



USSEST SEPARCE USSEST

DRAKE QUADRANGLE COLORADO - LARIMER COUNTY 7.5-MINUTE SERIES

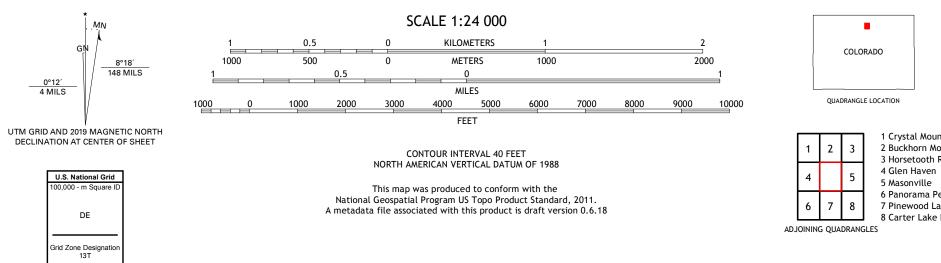


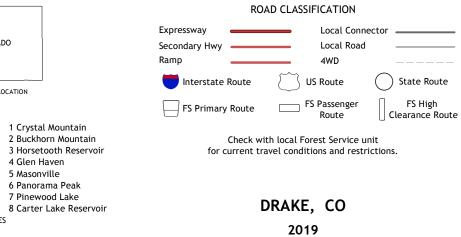


Produced by the United States Geological Survey North American Datum of 1983 (NAD83) World Geodetic System of 1984 (WGS84). Projection and 1 000-meter grid:Universal Transverse Mercator, Zone 13T This map is not a legal document. Boundaries may be generalized for this map scale. Private lands within government reservations may not be shown. Obtain permission before entering private lands.

Imagery......NAIP, August 2017 - January 2018 Roads.....U.S. Census Bureau, 2016 Roads within US Forest Service Lands.......FSTopo Data with limited Forest Service updates, 2013 - 2016 Names.......GNIS, 1978 - 2019 Hydrography......National Hydrography Dataset, 2004 - 2019 Contours.....Nultiple sources; see metadata file 2017 - 2018 Public Land Survey System......BLM, 2018 Wetlands.....FWS National Wetlands Inventory 1975 - 1976

_____0°12′ 4 MILS





NSN. 7643016358760 NGA REF NO. USGSX24K12752