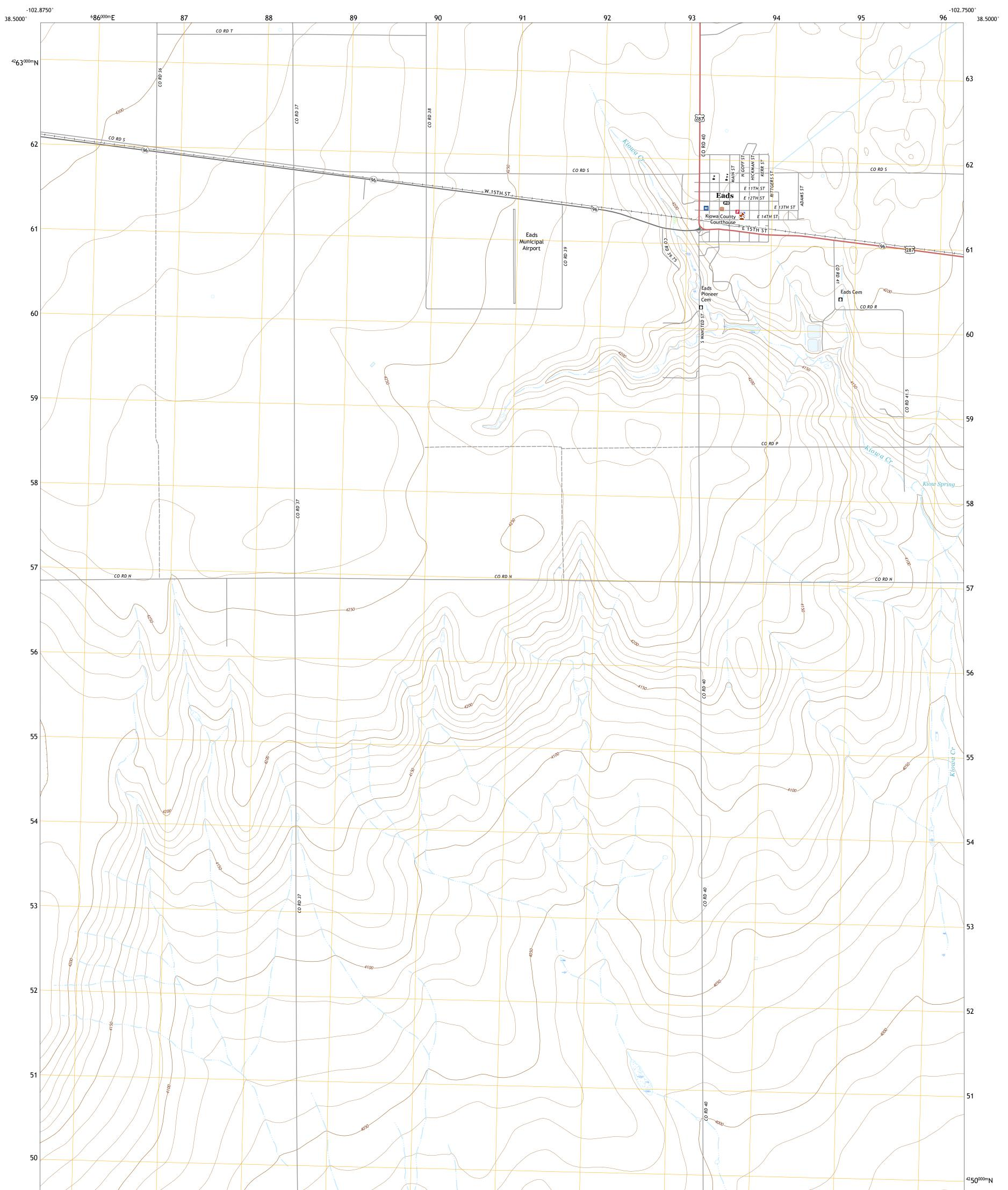
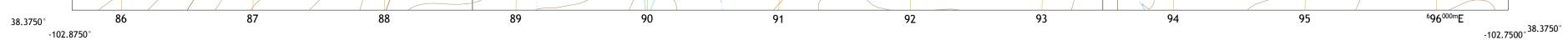




EADS QUADRANGLE COLORADO - KIOWA COUNTY 7.5-MINUTE SERIES





Produced by the United States Geological Survey North American Datum of 1983 (NAD83) World Geodetic System of 1984 (WGS84). Projection and 1 000-meter grid:Universal Transverse Mercator, Zone 13S This map is not a legal document. Boundaries may be generalized for this map scale. Private lands within government reservations may not be shown. Obtain permission before entering private lands.

 Imagery......NAIP, August 2017 - October 2017

 Roads......U.S.
 Census
 Bureau,
 2016

 Names.....GNIS, 1978 - 2019

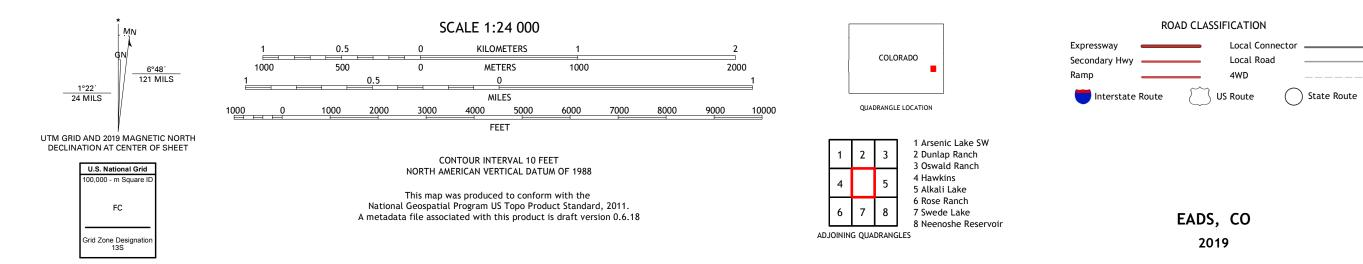
 Hydrography.....National
 Hydrography Dataset,
 2002 - 2018

 Contours.....National
 Elevation
 Dataset,
 2007

 Boundaries.....Multiple
 sources; see
 metadata
 file
 2017 - 2018

 Public
 Land
 Survey
 System.......BLM,
 2018

 Wetlands......FWS
 National
 Wetlands
 Inventory
 1975



NSN. 7 6 4 3 0 1 6 3 5 8 7 7 5 NGA REF NO. US GS X 2 4 K 1 3 2 1 9