
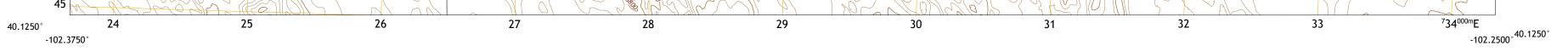




ECKLEY NE QUADRANGLE COLORADO - YUMA COUNTY 7.5-MINUTE SERIES





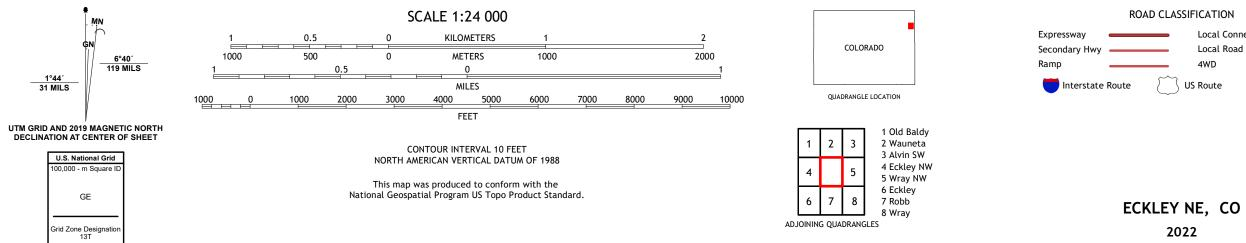
**Produced by the United States Geological Survey** North American Datum of 1983 (NAD83) World Geodetic System of 1984 (WGS84). Projection and 1 000-meter grid:Universal Transverse Mercator, Zone 13T This map is not a legal document. Boundaries may be generalized for this map scale. Private lands within government reservations may not be shown. Obtain permission before entering private lands.

Imagery......NAIP, July 2017 - October 2017

Roads......NAIP, July 2017 - October 2017

Roads......Naiperstanding

With a stream of the st





2022

