


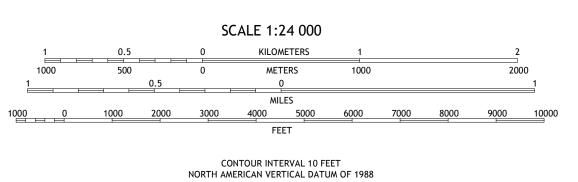
61

39.8750°

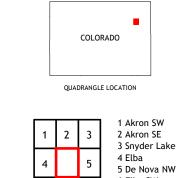
 $\textbf{-103.1250}^{\circ}$



Grid Zone Designatio 13S



This map was produced to conform with the National Geospatial Program US Topo Product Standard, 2011. A metadata file associated with this product is draft version 0.6.18



ADJOINING QUADRANGLES

6 Elba SW 7 Elba SE 8 De Nova



⁶71^{000m}E

-103.0000° 39.8750°