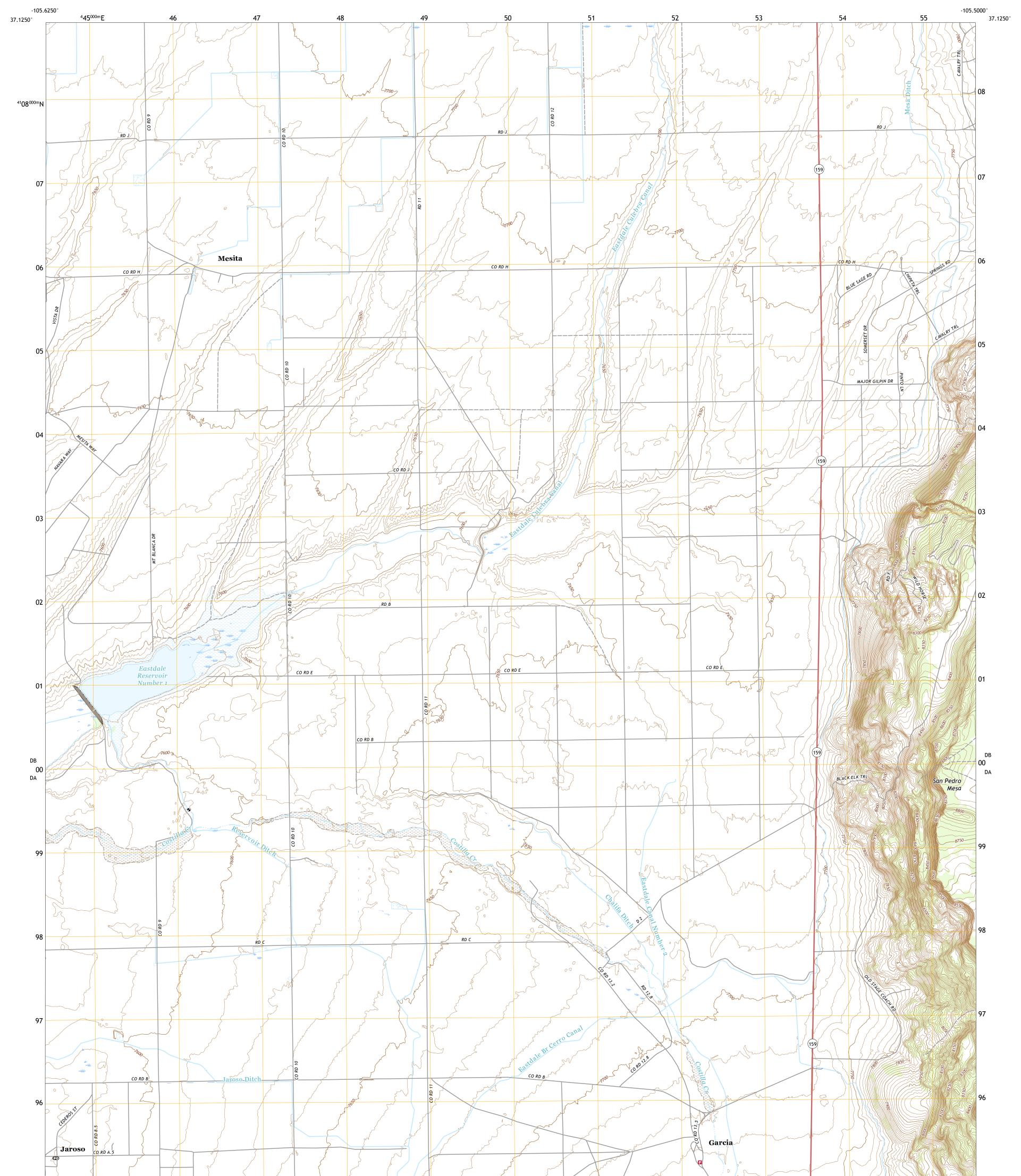
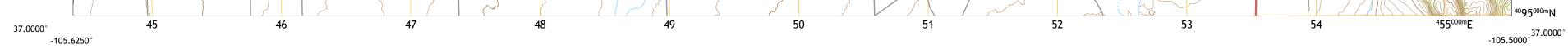


## U.S. DEPARTMENT OF THE INTERIOR U.S. GEOLOGICAL SURVEY










Produced by the United States Geological Survey North American Datum of 1983 (NAD83) World Geodetic System of 1984 (WGS84). Projection and 1 000-meter grid:Universal Transverse Mercator, Zone 13S This map is not a legal document. Boundaries may be generalized for this map scale. Private lands within government reservations may not be shown. Obtain permission before entering private lands.

Imagery.... Roads..... Names..... ...NAIP, October 2017 - November 2017 U.S. Census Bureau, 2016 .....GNIS, 1978 - 2017 .....National Hydrography Dataset, 2004 .....Multiple sources; see metadata file 2017 - 2018 Hydrography..... Contours.... Boundaries... ..FWS National Wetlands Inventory 1983 - 1985 Wetlands...



## NSN. 7643016358899

\_\_\_\_