


This map is not a legal document. Boundaries may be

entering private lands.

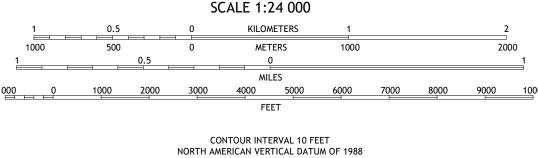
Imagery..... Roads..... Names.....

generalized for this map scale. Private lands within government reservations may not be shown. Obtain permission before

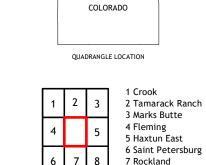


700 FF GF

FE GE



This map was produced to conform with the National Geospatial Program US Topo Product Standard.



ADJOINING QUADRANGLES

8 Haxtun SE

