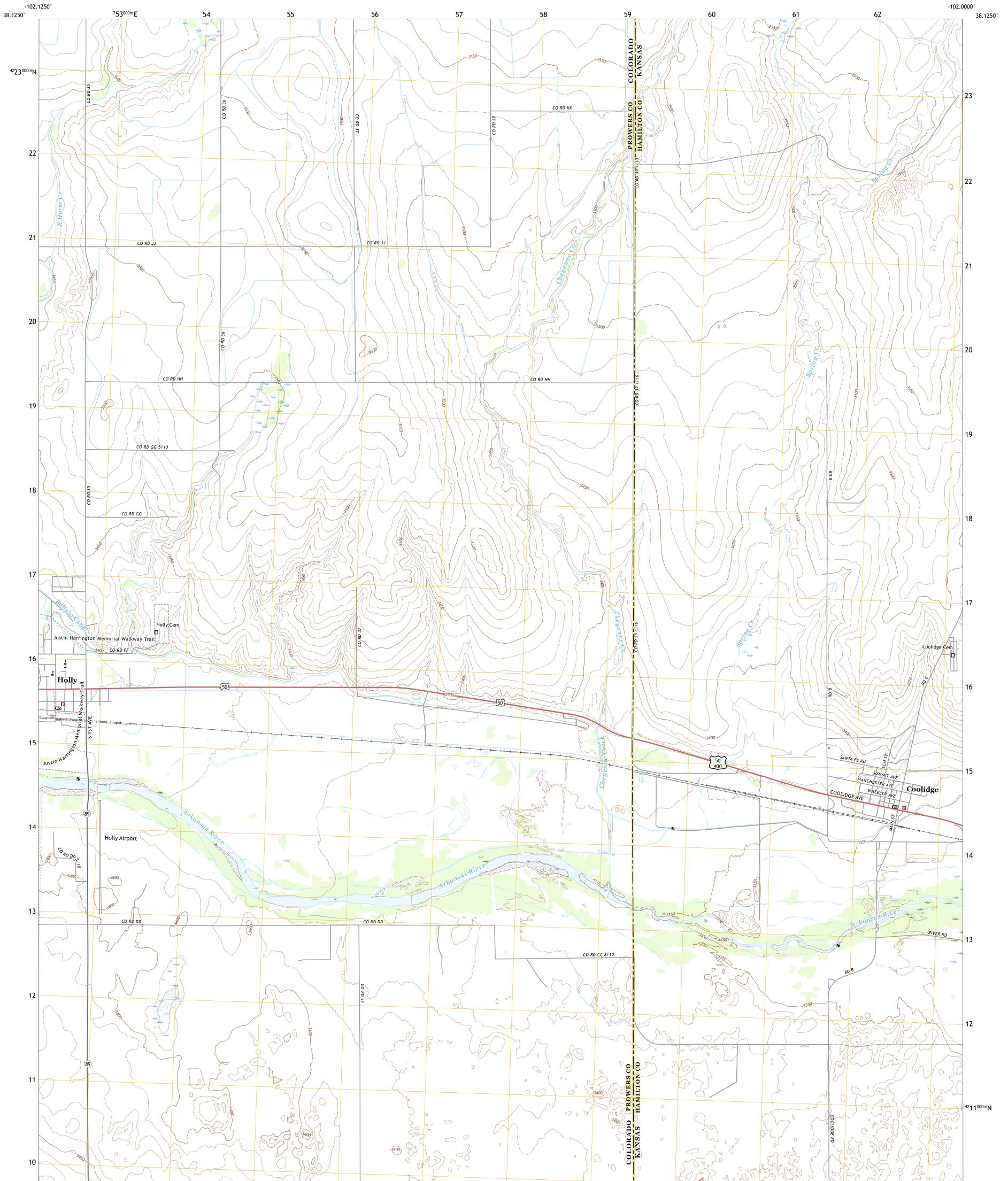



## U.S. DEPARTMENT OF THE INTERIOR U.S. GEOLOGICAL SURVEY



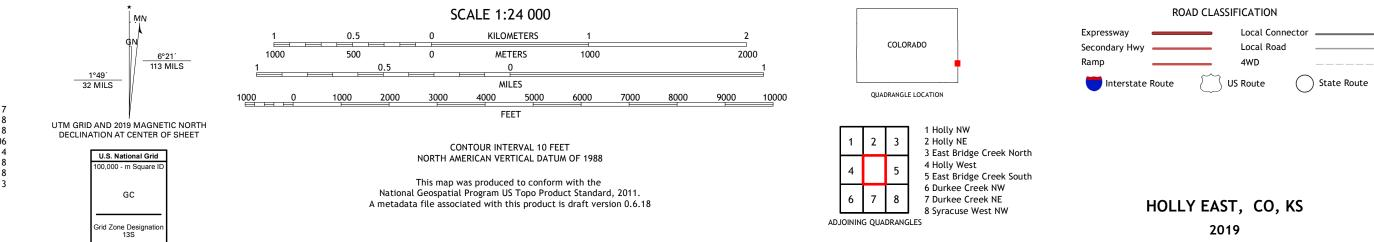
HOLLY EAST QUADRANGLE COLORADO - KANSAS 7.5-MINUTE SERIES





Produced by the United States Geological Survey North American Datum of 1983 (NAD83) World Geodetic System of 1984 (WGS84). Projection and 1 000-meter grid:Universal Transverse Mercator, Zone 135 This map is not a legal document. Boundaries may be generalized for this map scale. Private lands within government reservations may not be shown. Obtain permission before entering private lands.

Imagery......NAIP, August 2017 - October 2017Roads......NAIP, August 2017 - October 2017Roads......National KydrographyHydrography.....National Hydrography Dataset, 2002 - 2006Contours.....National Elevation Dataset, 2007 - 2014Boundaries.....Multiple sources; see metadata file 2017 - 2018Public Land Survey System......BLM, 2016 - 2018Wetlands.....FWS National Wetlands Inventory 1975 - 2013



## NSN. 7 6 4 3 0 1 6 3 5 9 0 5 3 NGA REF NO. US GSX 2 4 K 2 0 7 6 7