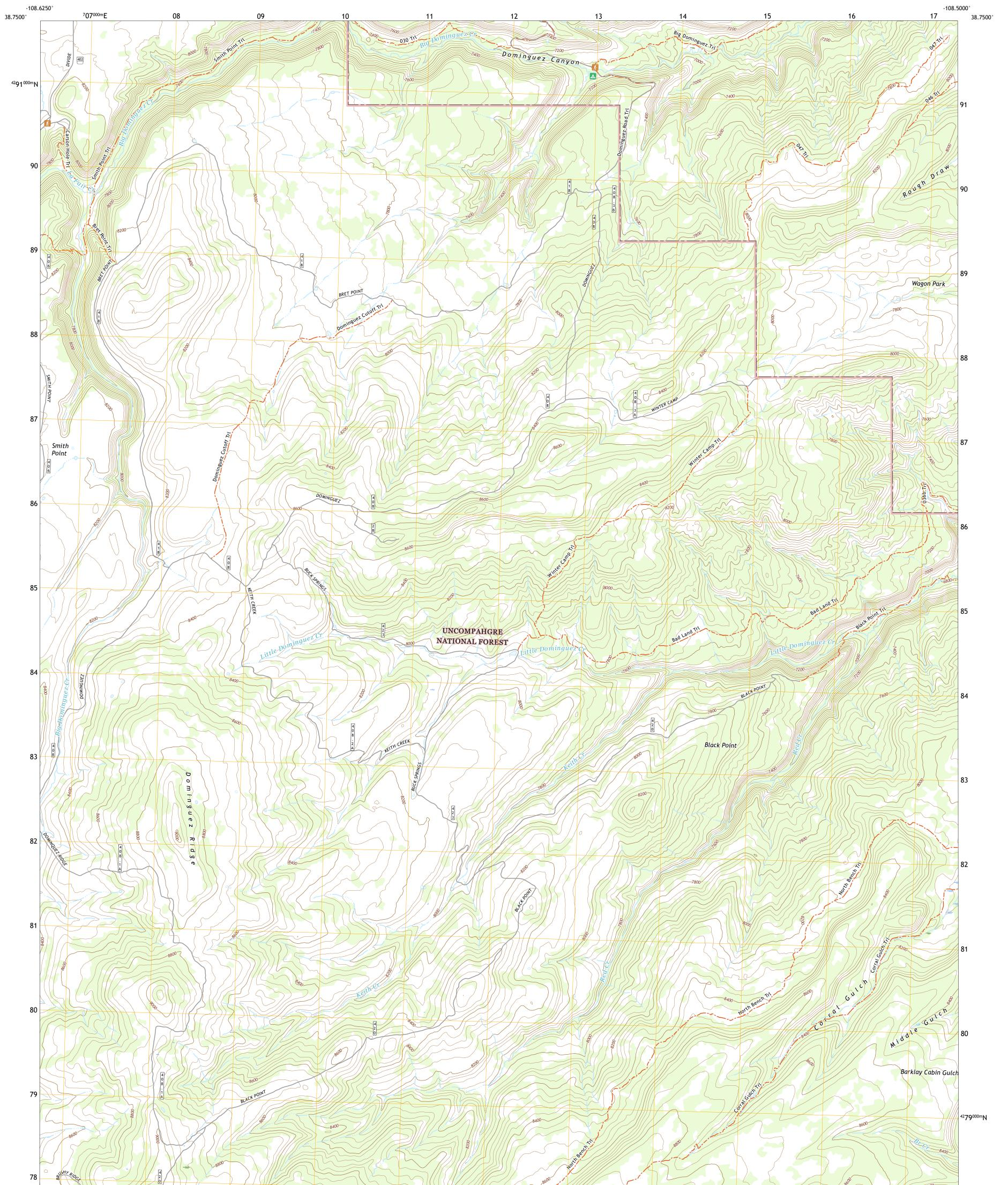





PORTST STRUCT

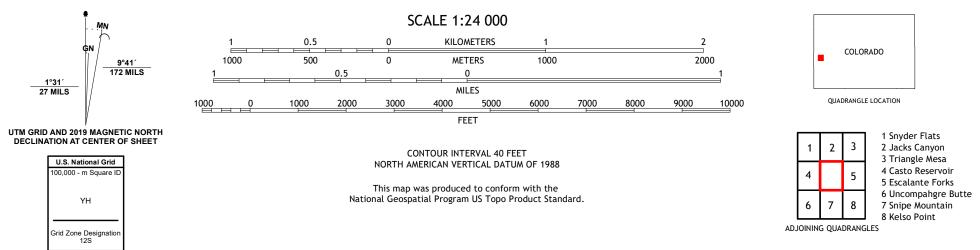
KEITH CREEK QUADRANGLE COLORADO - MESA COUNTY 7.5-MINUTE SERIES





Produced by the United States Geological Survey North American Datum of 1983 (NAD83) World Geodetic System of 1984 (WGS84). Projection and 1 000-meter grid:Universal Transverse Mercator, Zone 12S This map is not a legal document. Boundaries may be generalized for this map scale. Private lands within government reservations may not be shown. Obtain permission before entering private lands.

Imagery......NAIP, October 2017 - January 2018 Roads......NAIP, October 2017 - January 2018 Roads within US Forest Service Lands........FSTopo Data with limited Forest Service updates, 2013 Names.......GNIS, 1978 - 2020 Hydrography......National Hydrography Dataset, 2002 - 2020 Contours......National Elevation Dataset, 2017 Boundaries......Multiple sources; see metadata file 2017 - 2021 Public Land Survey System......BLM, 2021 Wetlands......BLM, 2021



ROAD CLASSIFICATION







2022