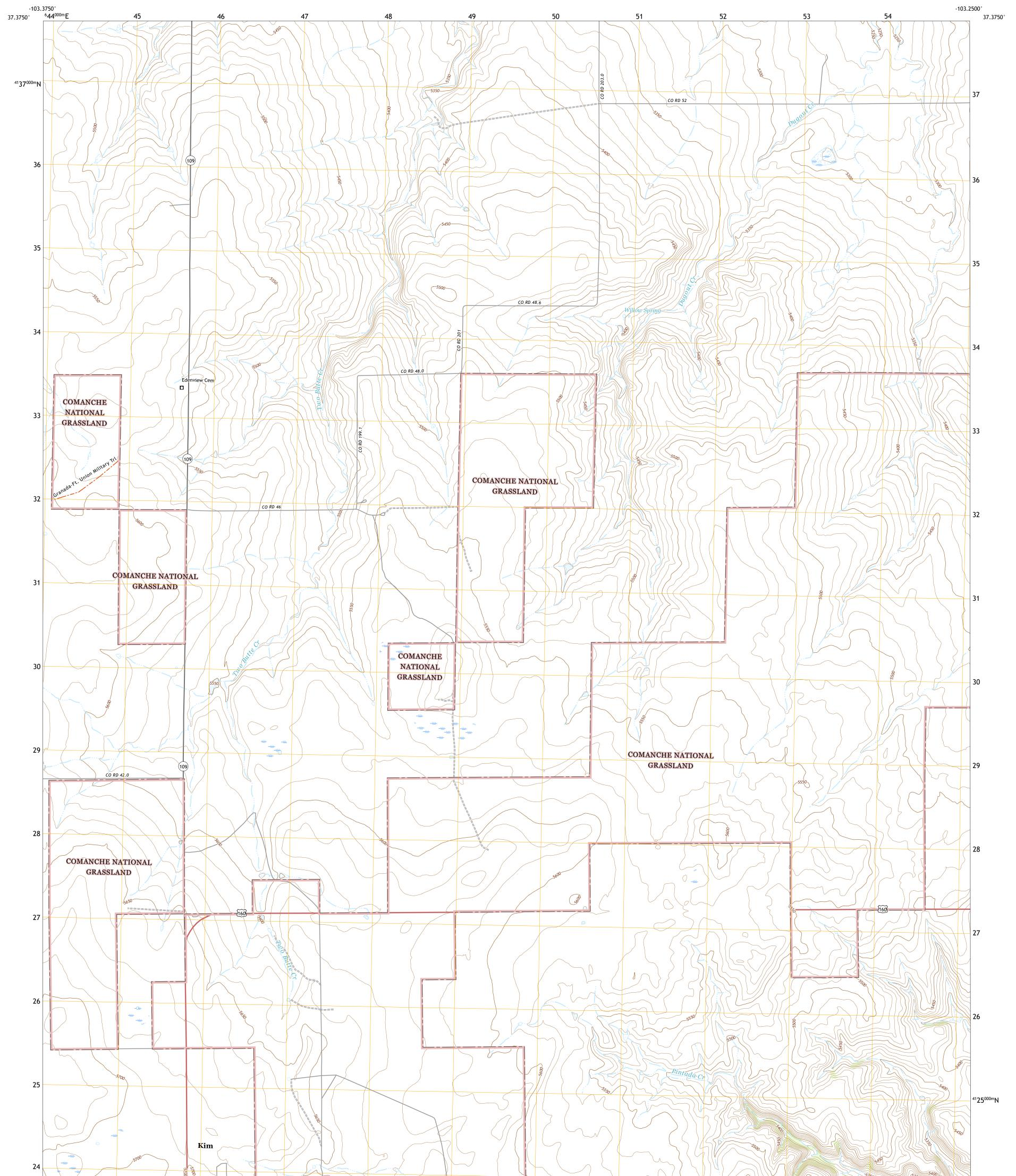


U.S. DEPARTMENT OF THE INTERIOR U.S. GEOLOGICAL SURVEY



TORIST STRUCE

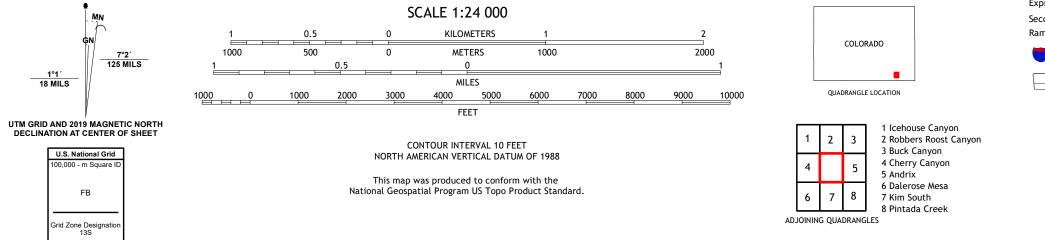
KIM NORTH QUADRANGLE COLORADO - LAS ANIMAS COUNTY 7.5-MINUTE SERIES



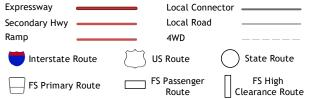


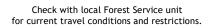
Produced by the United States Geological Survey North American Datum of 1983 (NAD83) World Geodetic System of 1984 (WGS84). Projection and 1 000-meter grid:Universal Transverse Mercator, Zone 13S This map is not a legal document. Boundaries may be generalized for this map scale. Private lands within government reservations may not be shown. Obtain permission before entering private lands.

Imagery......NAIP, August 2017 - November 2017 Roads......U.S. Census Bureau, 2016 Roads within US Forest Service Lands........FSTopo Data with limited Forest Service updates, 2013 Names.......GNIS, 1978 - 2021 Hydrography......Rational Hydrography Dataset, 2004 - 2020 Contours......Multiple sources; see metadata file 2017 - 2021 Public Land Survey System.......BLM, 2021 Wetlands......BLM, 2021



ROAD CLASSIFICATION





KIM NORTH, CO

2022