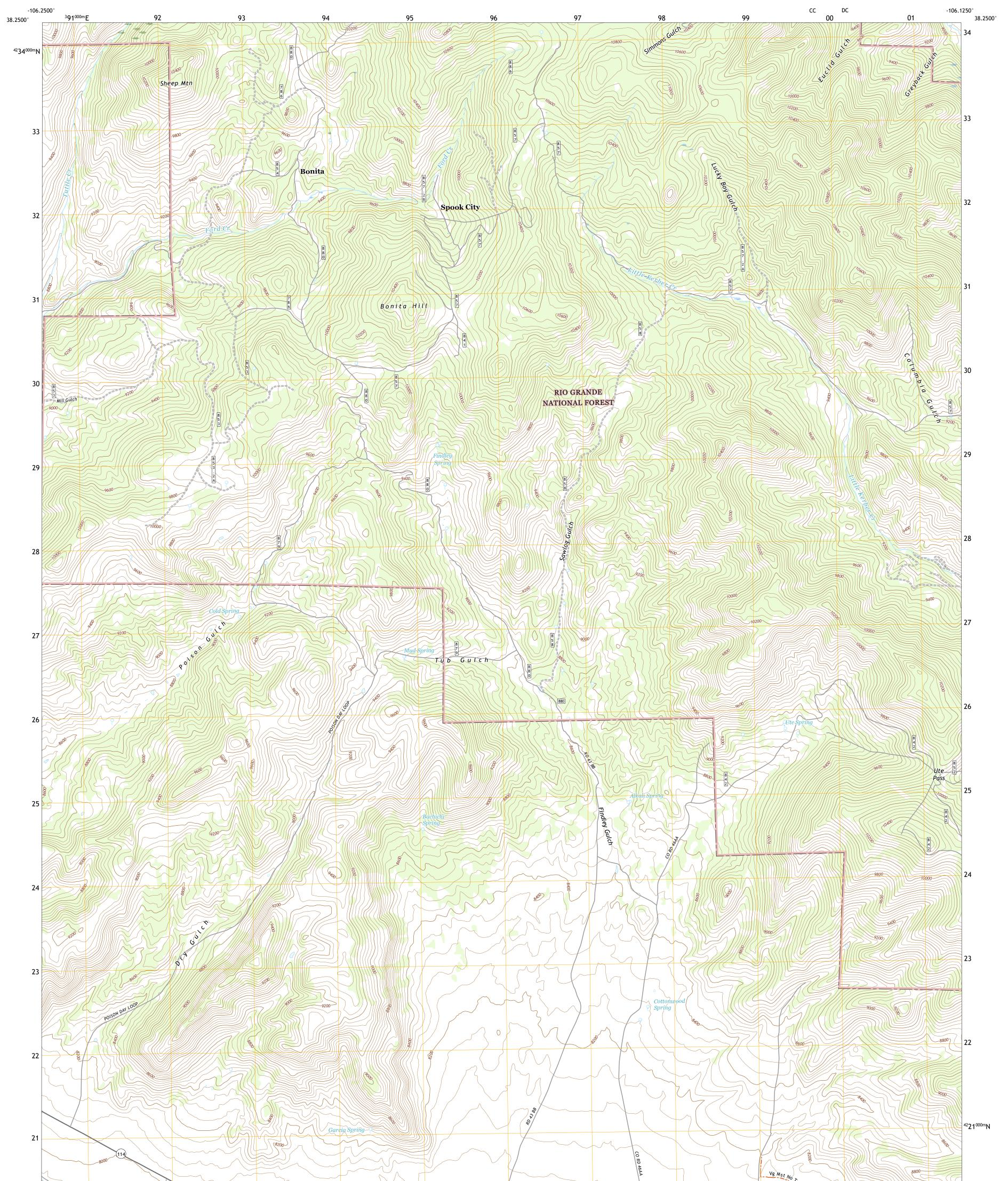





TRANSFER SERVICE

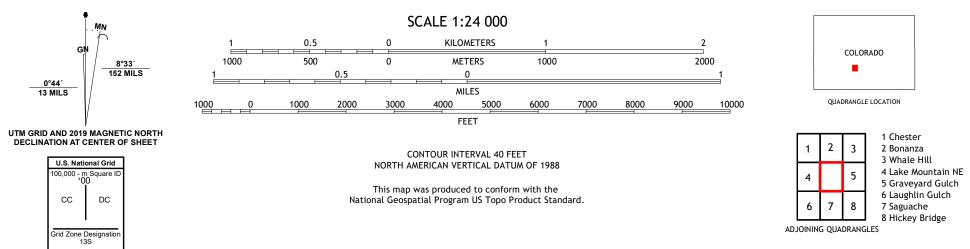
KLONDIKE MINE QUADRANGLE COLORADO - SAGUACHE COUNTY 7.5-MINUTE SERIES





Produced by the United States Geological Survey North American Datum of 1983 (NAD83) World Geodetic System of 1984 (WGS84). Projection and 1 000-meter grid:Universal Transverse Mercator, Zone 13S This map is not a legal document. Boundaries may be generalized for this map scale. Private lands within government reservations may not be shown. Obtain permission before entering private lands.

Imagery......NAIP, October 2017 - January 2018 Roads.....U.S. Census Bureau, 2016 - 2016 Roads within US Forest Service Lands......FSTopo Data with limited Forest Service updates, 2013 Names......GNIS, 1978 - 2019 Hydrography.....National Hydrography Dataset, 2004 - 2019 Contours.....Multiple sources; see metadata file 2017 - 2021 Public Land Survey System......BLM, 2021 Wetlands......BLM, 2021



ROAD CLASSIFICATION



Check with local Forest Service unit for current travel conditions and restrictions.

KLONDIKE MINE, CO

2022