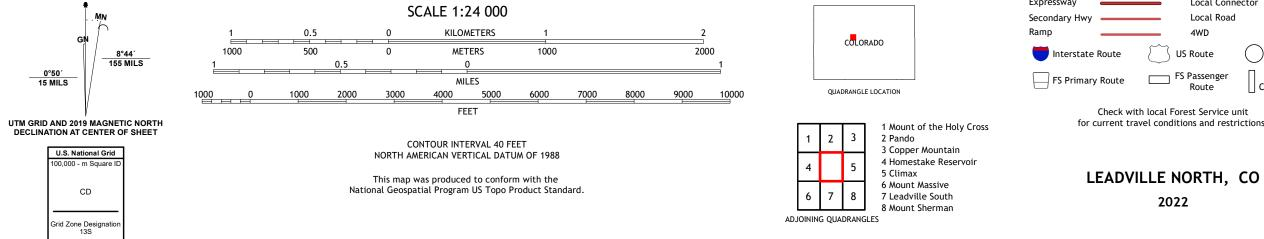


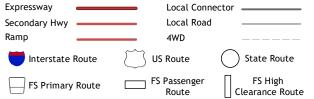



Produced by the United States Geological Survey North American Datum of 1983 (NAD83) World Geodetic System of 1984 (WGS84). Projection and 1 000-meter grid:Universal Transverse Mercator, Zone 13S This map is not a legal document. Boundaries may be generalized for this map scale. Private lands within government reservations may not be shown. Obtain permission before entering private lands.

Imagery.....NAIP, October 2017 - January 2018 Roads......U.S. Census Bureau, 2016 - 2016 Roads within US Forest Service Lands......FSTopo Data



ROAD CLASSIFICATION





2022

NSN. 7 6 4 3 0 1 6 3 5 9 2 3 8 NGA REF NO.U S G S X 2 4 K 2 5 2 2 6