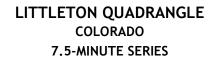
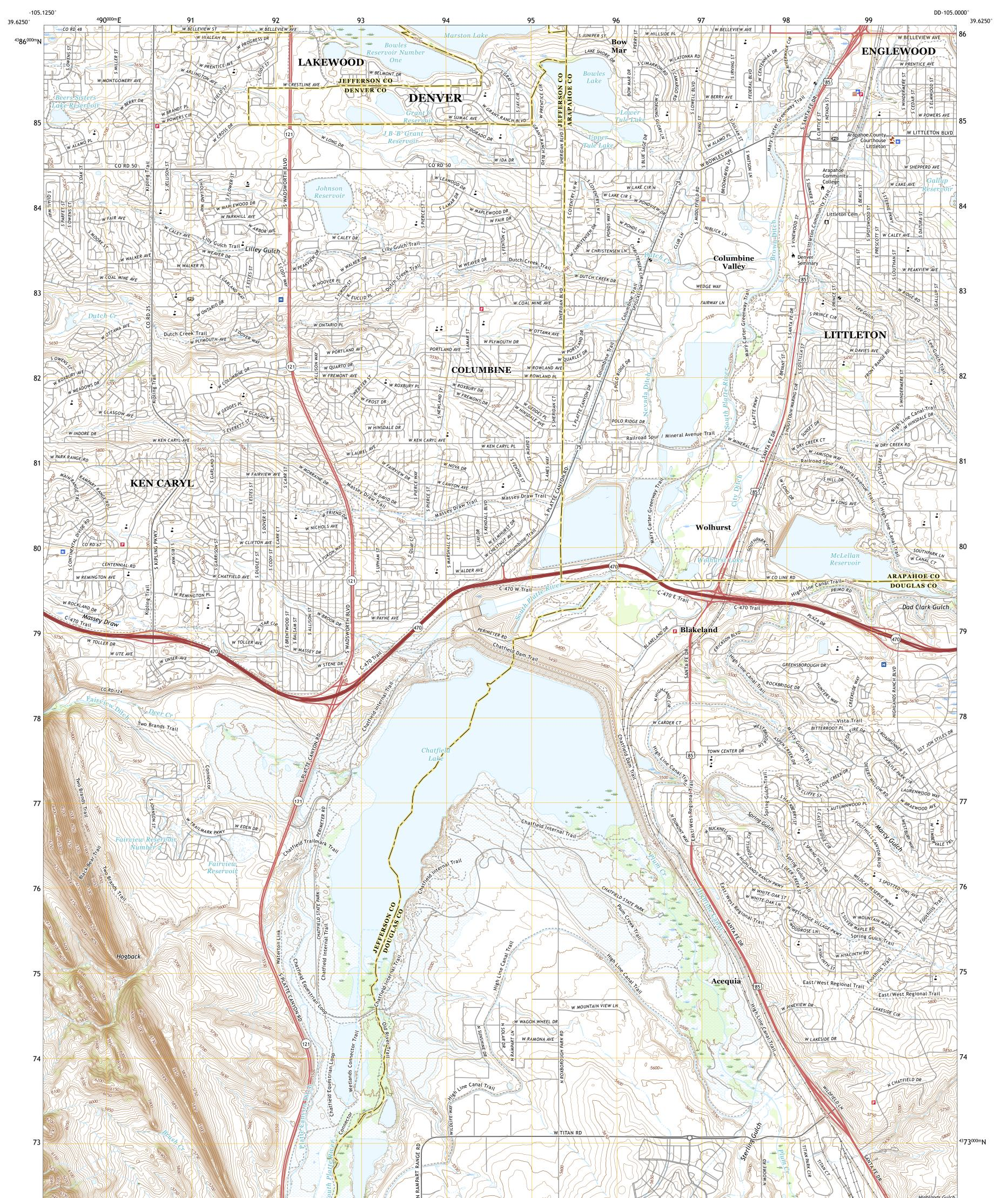


U.S. DEPARTMENT OF THE INTERIOR U.S. GEOLOGICAL SURVEY



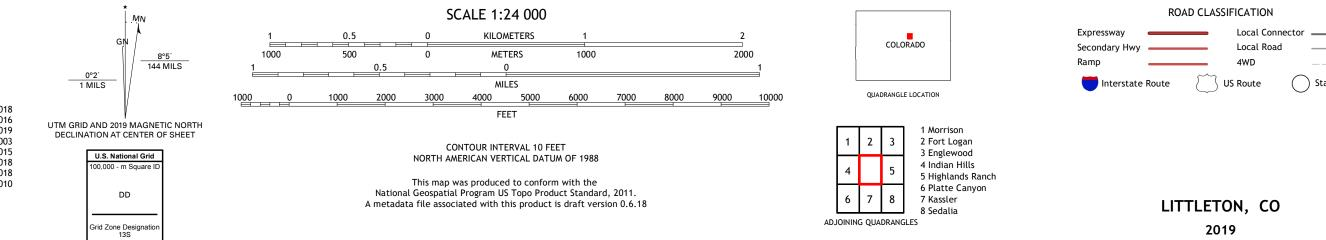






Produced by the United States Geological Survey North American Datum of 1983 (NAD83) World Geodetic System of 1984 (WGS84). Projection and 1 000-meter grid:Universal Transverse Mercator, Zone 13S This map is not a legal document. Boundaries may be generalized for this map scale. Private lands within government reservations may not be shown. Obtain permission before entering private lands.

ImageryNAIP, September 2017 - January 2018RoadsU.S.CensusBureau,2016NamesGNIS, 1978 - 2019HydrographyDataset,2003ContoursNationalHydrographyDataset,2015BoundariesMultiplesources;seemetadatafile2017 - 2018PublicLandSurveySystemBLM,2018WetlandsFWSNationalWetlandsInventory1975 - 2010



NSN. 7 6 4 3 0 1 6 3 5 9 2 5 9 NGA REF NO. US GSX24 K26096

State Route