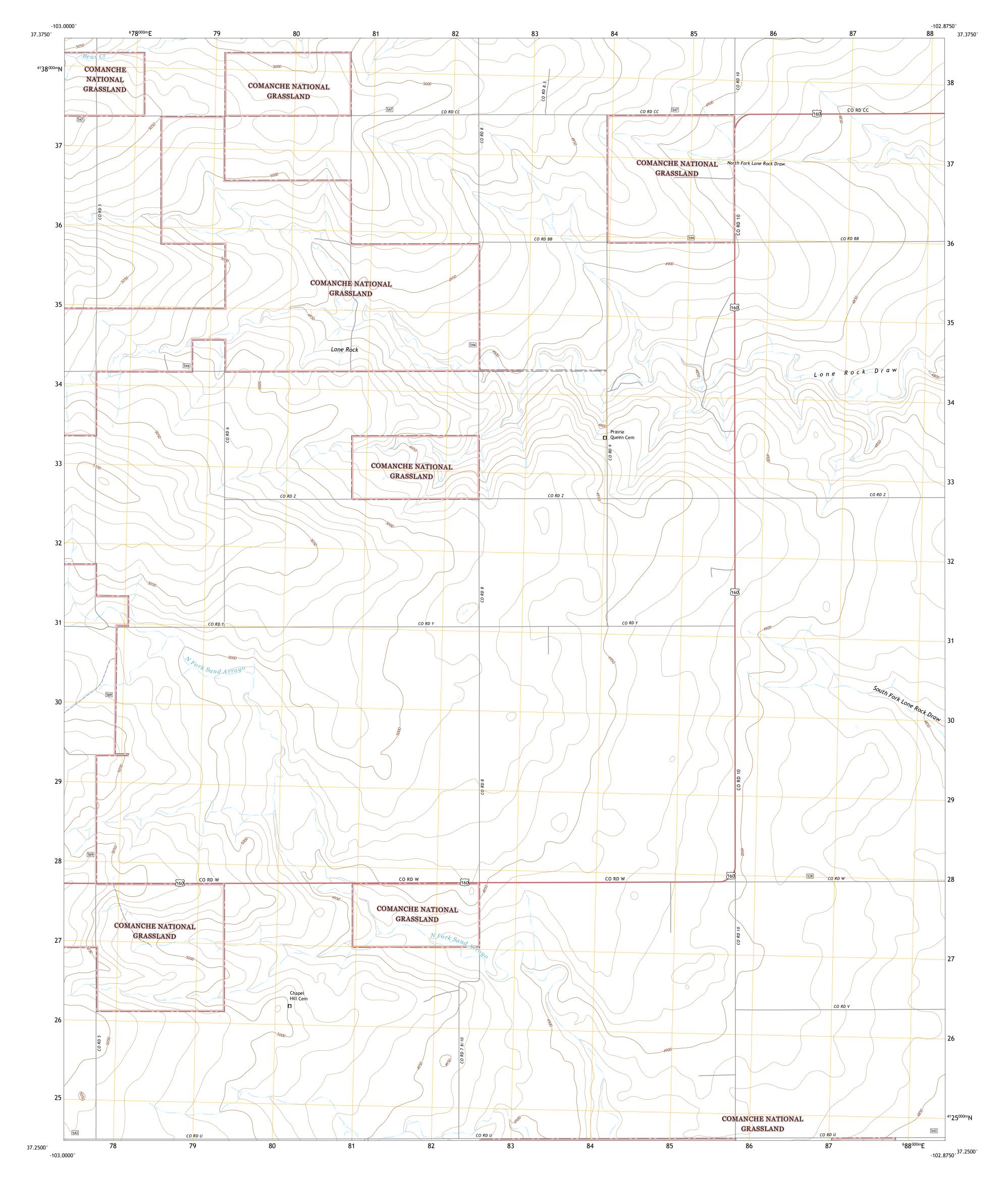


## U.S. DEPARTMENT OF THE INTERIOR U.S. GEOLOGICAL SURVEY

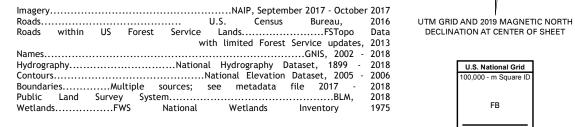


USSEST SEPARCE USSEST

LONE ROCK QUADRANGLE COLORADO - BACA COUNTY 7.5-MINUTE SERIES



Produced by the United States Geological Survey North American Datum of 1983 (NAD83) World Geodetic System of 1984 (WGS84). Projection and 1 000-meter grid:Universal Transverse Mercator, Zone 13S This map is not a legal document. Boundaries may be generalized for this map scale. Private lands within government reservations may not be shown. Obtain permission before entering private lands.



. MN

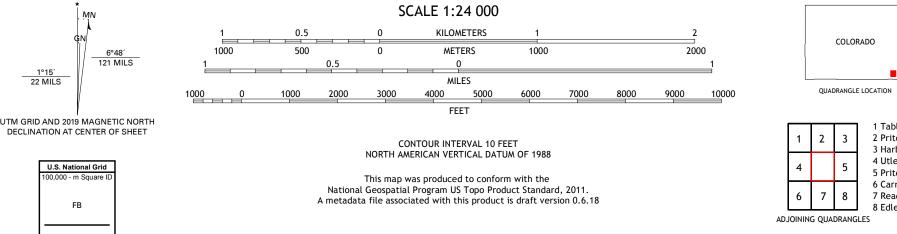
ĠΝ

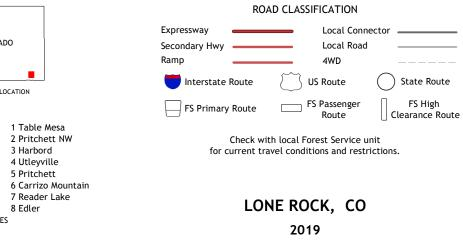
U.S. National Grid 100,000 - m Square ID

FB

Grid Zone Designati 13S

\_\_\_\_\_1°15′ \_\_\_\_\_22 MILS





3 Harbord

4 Utleyville

5 Pritchett

