




National

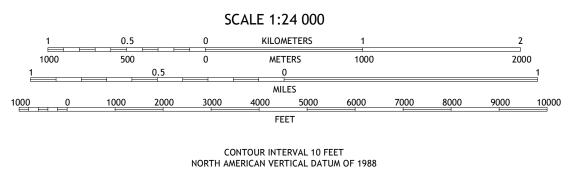
Produced by the United States Geological Survey

North American Datum of 1983 (NAD83)



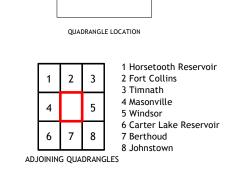
DE

Grid Zone Designati 13T



This map was produced to conform with the National Geospatial Program US Topo Product Standard, 2011.

A metadata file associated with this product is draft version 0.6.18



COLORADO

ROAD CLASSIFICATION

US Route

Secondary Hwy -

Interstate Route

Local Road

State Route

4WD