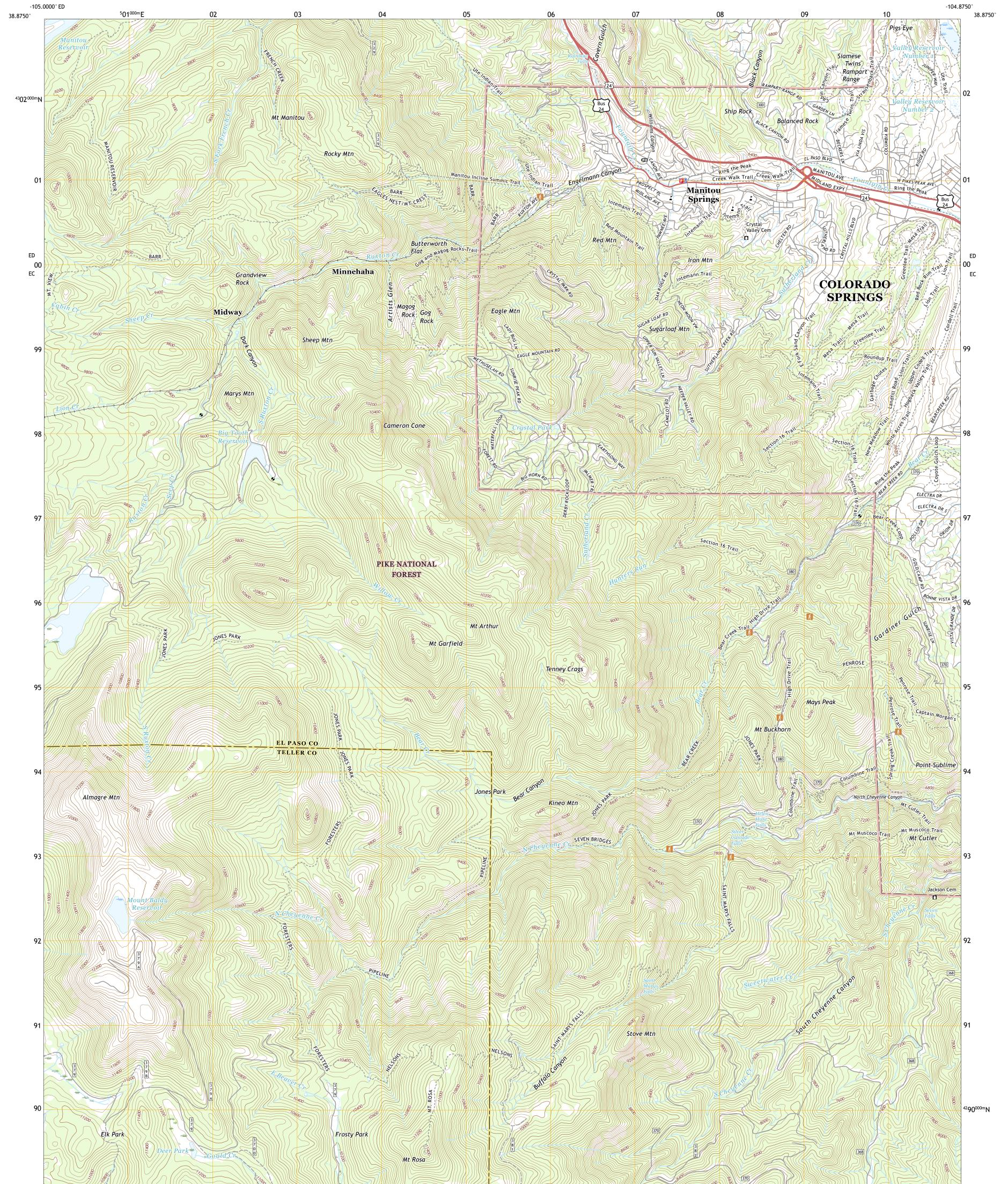




USSEST SEPARCE USSEST

MANITOU SPRINGS QUADRANGLE COLORADO 7.5-MINUTE SERIES




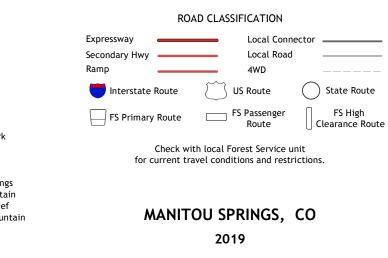


Produced by the United States Geological Survey North American Datum of 1983 (NAD83) World Geodetic System of 1984 (WGS84). Projection and 1 000-meter grid:Universal Transverse Mercator, Zone 13S This map is not a legal document. Boundaries may be generalized for this map scale. Private lands within government reservations may not be shown. Obtain permission before entering private lands.

.....NAIP, November 2017 - January 2018 Imagery...

_____0°2′____ 1 MILS





NSN. 7643016359303 NGA REF NO. USGSX24K27482