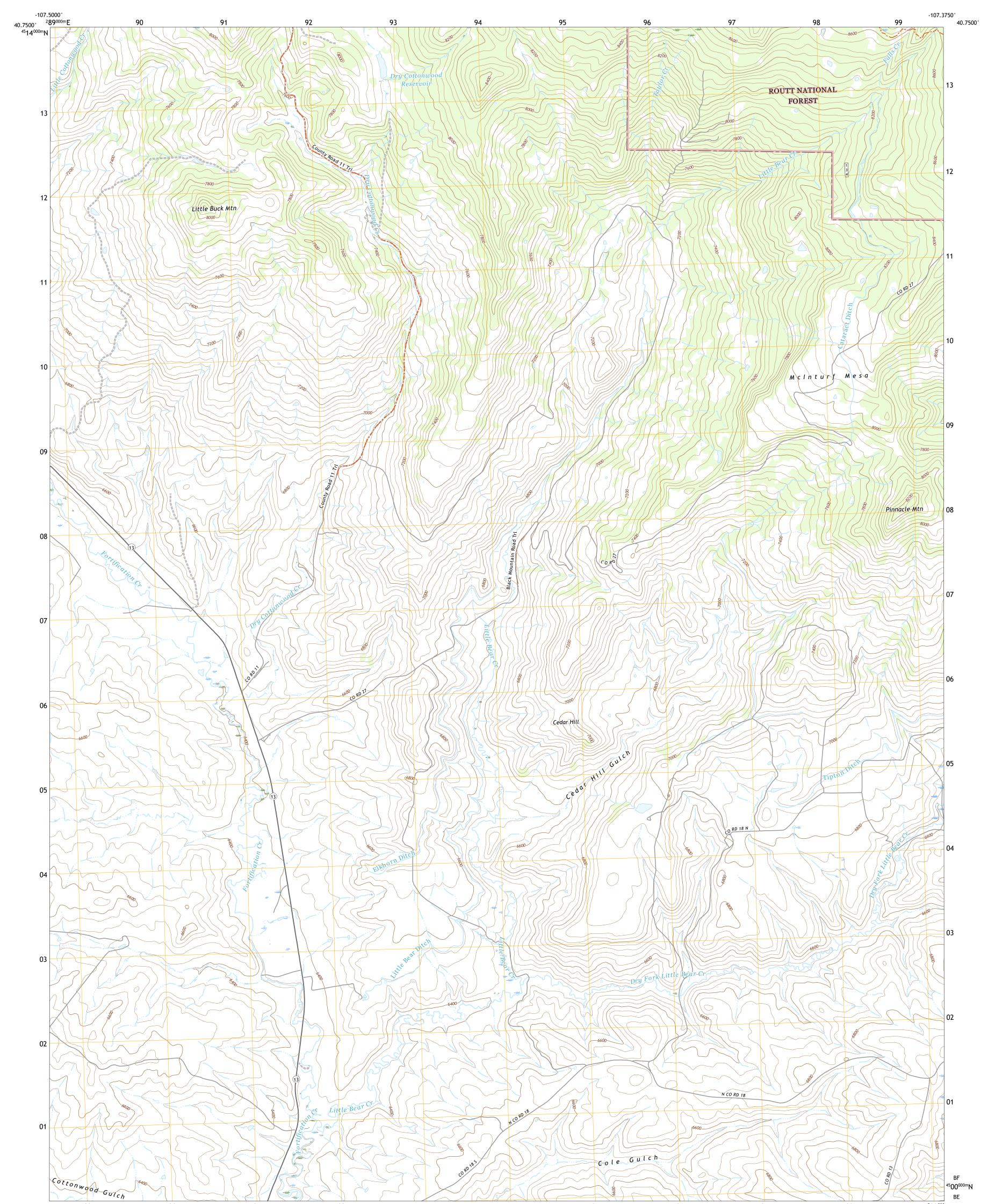


U.S. DEPARTMENT OF THE INTERIOR U.S. GEOLOGICAL SURVEY



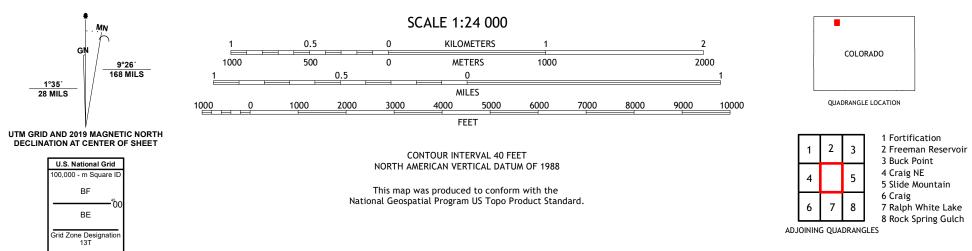
ULST SERVICE ULST SERVICE WITH TO WARDS MCINTURF MESA QUADRANGLE COLORADO - MOFFAT COUNTY 7.5-MINUTE SERIES

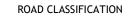


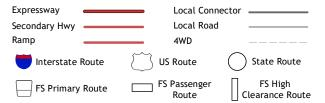


Produced by the United States Geological Survey North American Datum of 1983 (NAD83) World Geodetic System of 1984 (WGS84). Projection and 1 000-meter grid:Universal Transverse Mercator, Zone 13T This map is not a legal document. Boundaries may be generalized for this map scale. Private lands within government reservations may not be shown. Obtain permission before entering private lands.

Imagery......NAIP, August 2017 - January 2018 Roads.....U.S. Census Bureau, 2016 - 2016 Roads within US Forest Service Lands......FSTopo Data with limited Forest Service updates, 2013 Names......GNIS, 2017 - 2019 Hydrography.....National Hydrography Dataset, 2003 - 2019 Contours.....Multiple sources; see metadata file 2017 - 2021 Public Land Survey System......BLM, 2021 Wetlands......BLM, 2021







Check with local Forest Service unit for current travel conditions and restrictions.

MCINTURF MESA, CO

2022