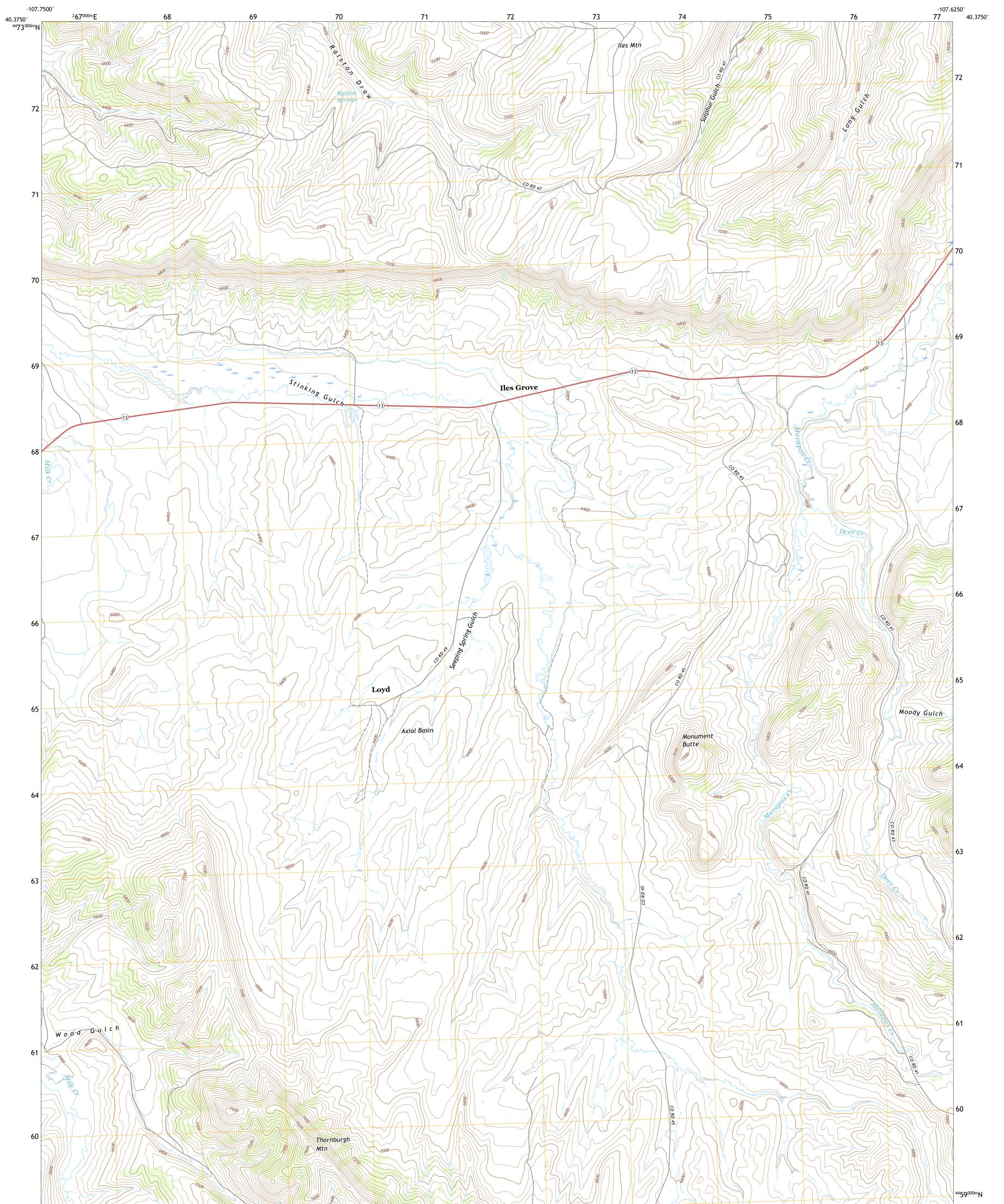
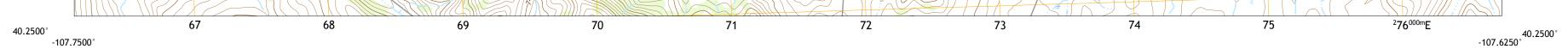


## U.S. DEPARTMENT OF THE INTERIOR U.S. GEOLOGICAL SURVEY



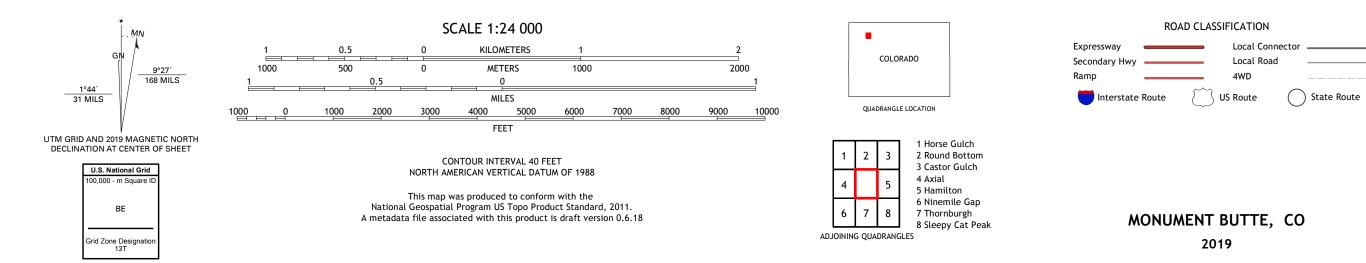
MONUMENT BUTTE QUADRANGLE COLORADO - MOFFAT COUNTY 7.5-MINUTE SERIES





Produced by the United States Geological Survey North American Datum of 1983 (NAD83) World Geodetic System of 1984 (WGS84). Projection and 1 000-meter grid:Universal Transverse Mercator, Zone 13T This map is not a legal document. Boundaries may be generalized for this map scale. Private lands within government reservations may not be shown. Obtain permission before entering private lands.

Imagery......NAIP, August 2017 - January 2018 Roads.....U.S. Census Bureau, 2016 Names......GNIS, 1978 - 2019 Hydrography.....National Hydrography Dataset, 2003 - 2019 Contours.....National Elevation Dataset, 2004 Boundaries.....Multiple sources; see metadata file 2017 - 2018 Public Land Survey System......BLM, 2018 Wetlands.....BLM, 2018



## NSN. 7 6 4 3 0 1 6 3 5 9 3 8 3 NGA REF NO. US GS X 2 4 K 3 0 0 3 5

\_\_\_\_