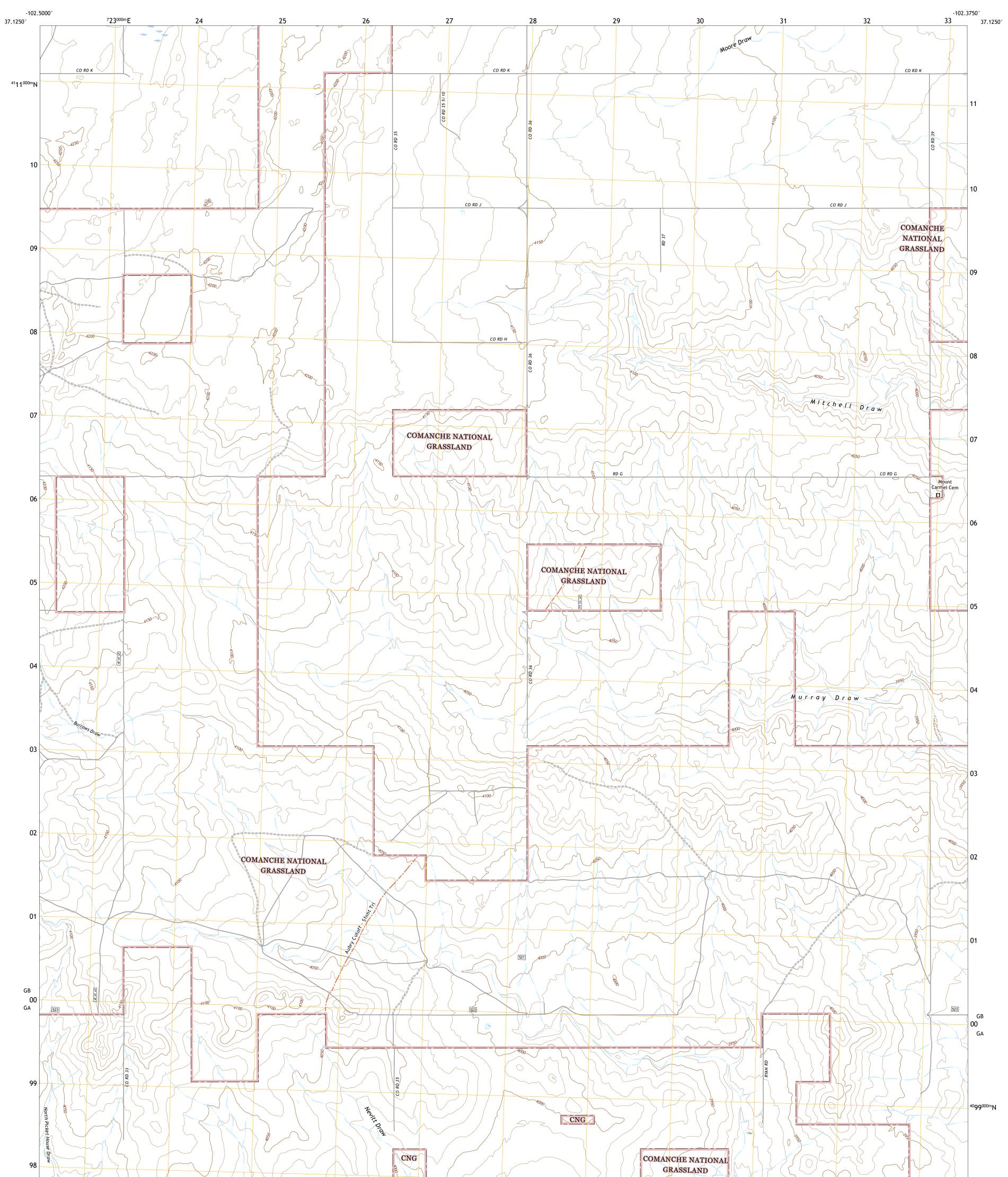



U.S. DEPARTMENT OF THE INTERIOR U.S. GEOLOGICAL SURVEY



PORTS STREET

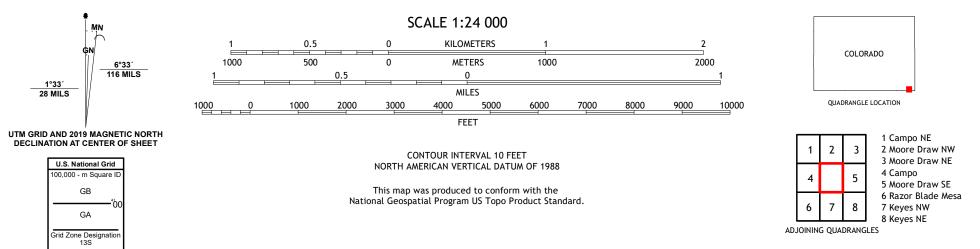
MOORE DRAW SW QUADRANGLE COLORADO - BACA COUNTY 7.5-MINUTE SERIES





Produced by the United States Geological Survey North American Datum of 1983 (NAD83) World Geodetic System of 1984 (WGS84). Projection and 1 000-meter grid:Universal Transverse Mercator, Zone 13S This map is not a legal document. Boundaries may be generalized for this map scale. Private lands within government reservations may not be shown. Obtain permission before entering private lands.

Imagery......NAIP, September 2017 - October 2017 Roads......U.S. Census Bureau, 2016 Roads within US Forest Service Lands........FSTopo Data with limited Forest Service updates, 2013 Names.......GNIS, 2015 - 2018 Hydrography......National Hydrography Dataset, 2005 - 2018 Contours.....Nultiple sources; see metadata file 2017 - 2021 Public Land Survey System......BLM, 2021 Wetlands......BLM, 2021



ROAD CLASSIFICATION



Check with local Forest Service unit for current travel conditions and restrictions.





NSN. 7643016359389 NGAREF NO.USGSX24K30105