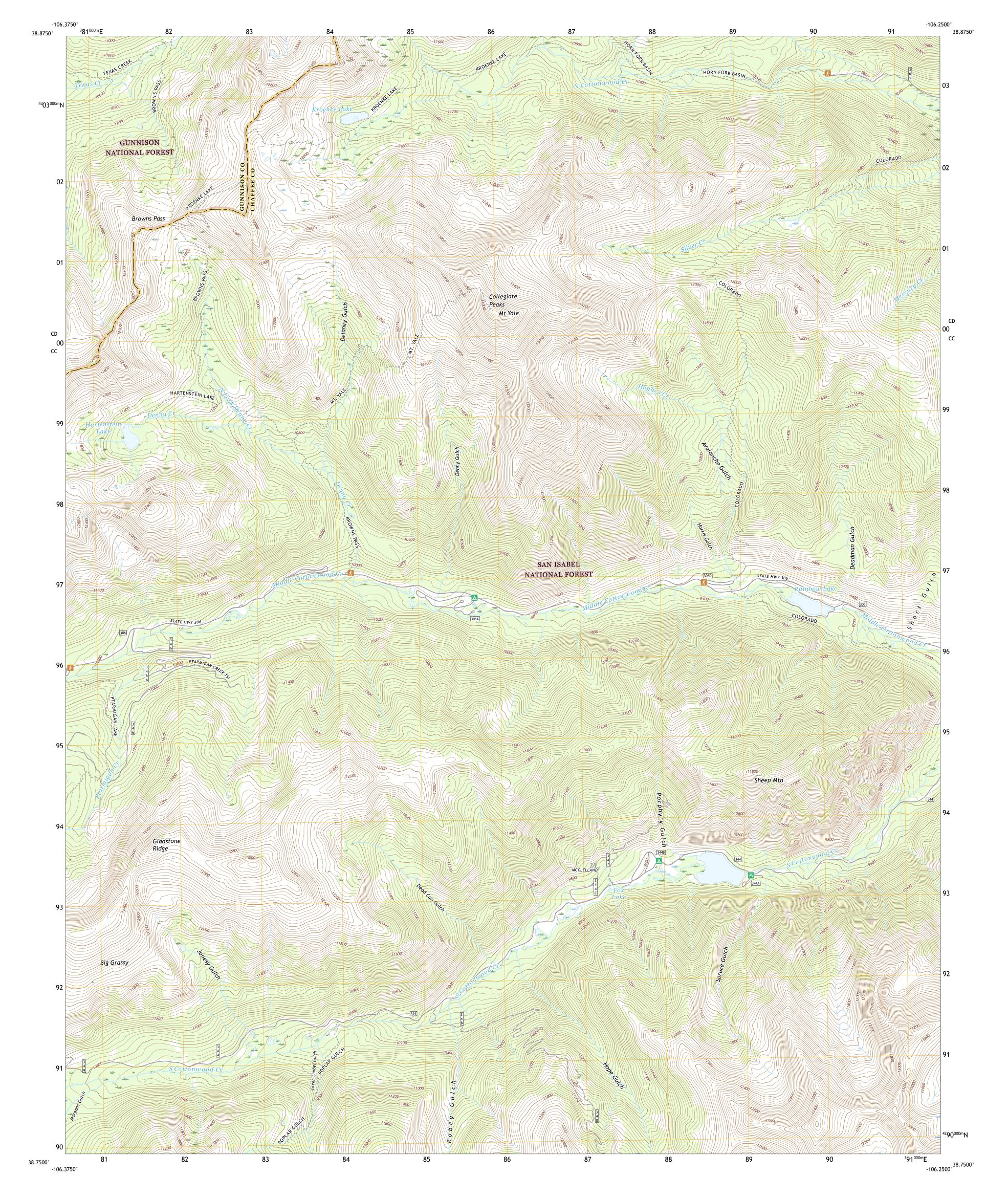


U.S. DEPARTMENT OF THE INTERIOR U.S. GEOLOGICAL SURVEY



ULS STORES

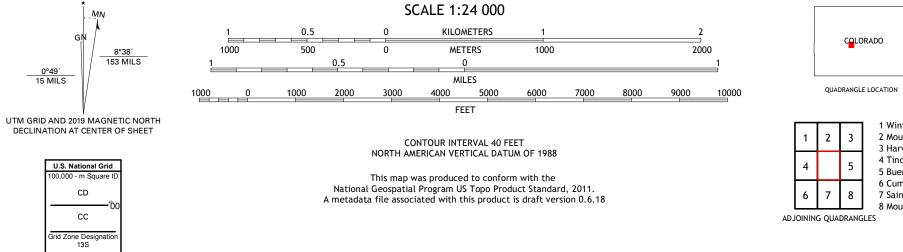
MOUNT YALE QUADRANGLE COLORADO 7.5-MINUTE SERIES

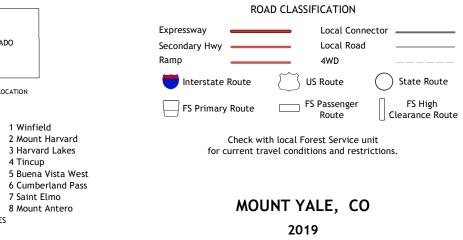


Produced by the United States Geological Survey North American Datum of 1983 (NAD83) World Geodetic System of 1984 (WGS84). Projection and 1 000-meter grid:Universal Transverse Mercator, Zone 13S This map is not a legal document. Boundaries may be generalized for this map scale. Private lands within government reservations may not be shown. Obtain permission before entering private lands.

.....NAIP, October 2017 - January 2018 Imagery..... Roads..... GŅ

0°49′ 15 MILS





1 Winfield

4 Tincup

7 Saint Elmo

