


⁵65^{000m}E

-104.2500° 38.3750°

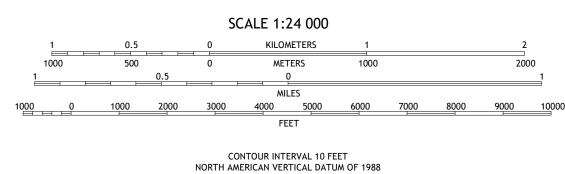
38.3750°

-104.3750°

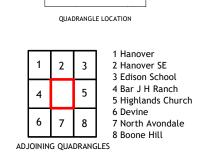


EC

Grid Zone Designatio 13S



This map was produced to conform with the National Geospatial Program US Topo Product Standard.



COLORADO