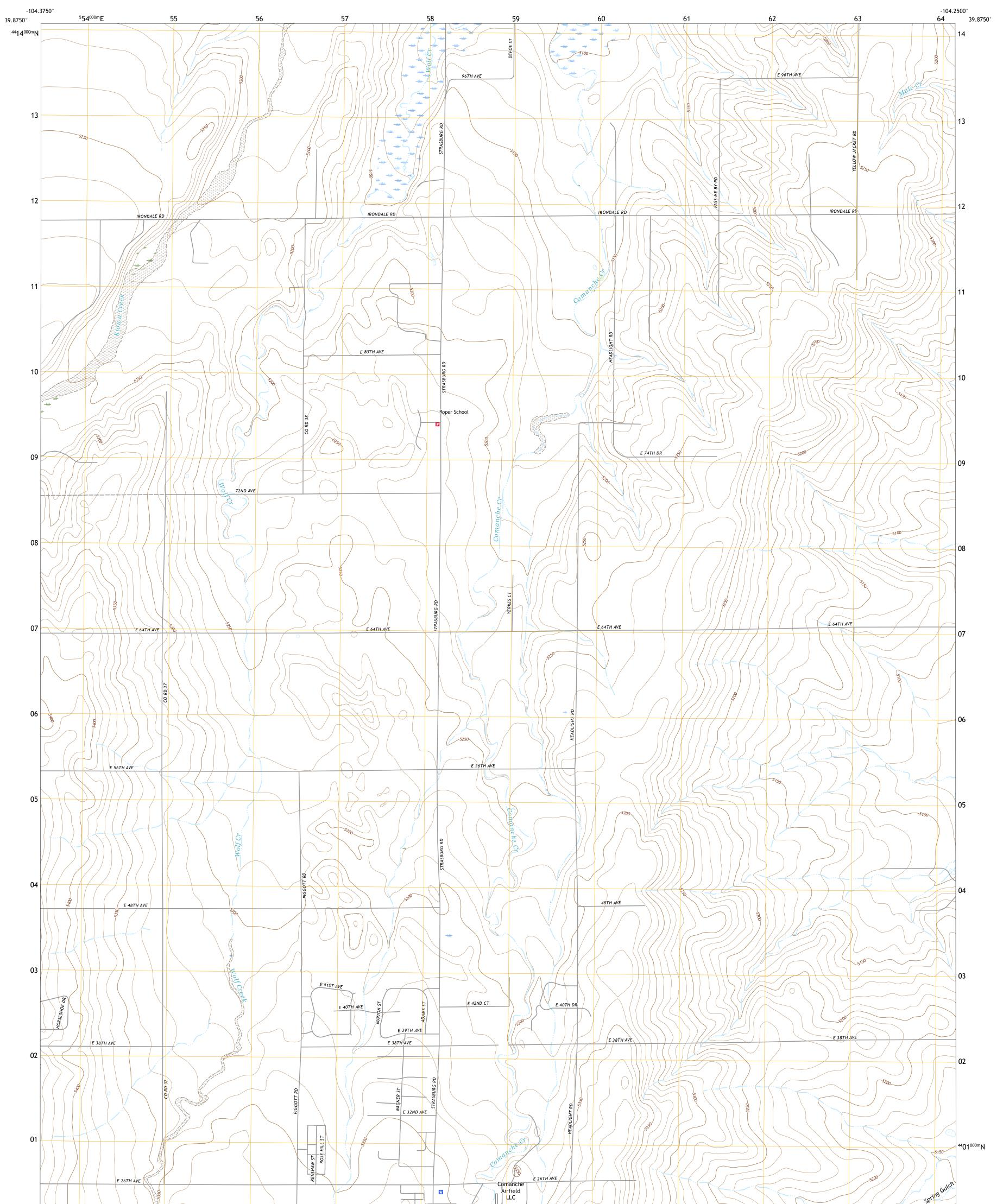
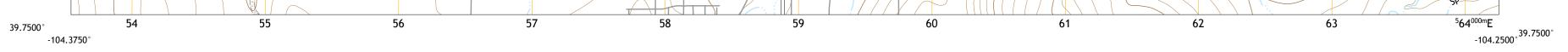


## U.S. DEPARTMENT OF THE INTERIOR U.S. GEOLOGICAL SURVEY



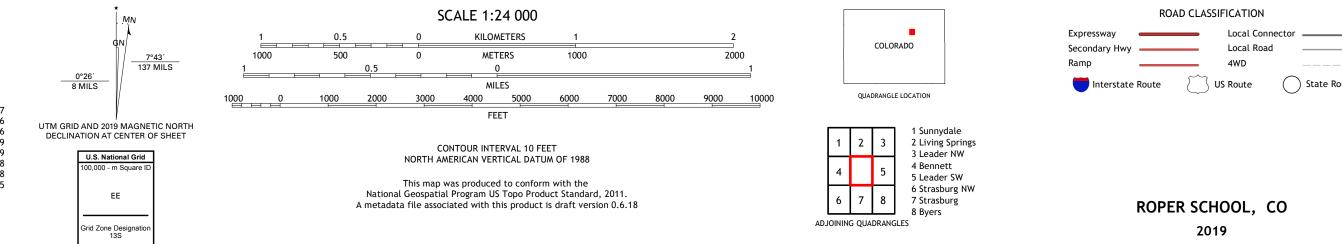
## ROPER SCHOOL QUADRANGLE COLORADO - ADAMS COUNTY 7.5-MINUTE SERIES





Produced by the United States Geological Survey North American Datum of 1983 (NAD83) World Geodetic System of 1984 (WGS84). Projection and 1 000-meter grid:Universal Transverse Mercator, Zone 135 This map is not a legal document. Boundaries may be generalized for this map scale. Private lands within government reservations may not be shown. Obtain permission before entering private lands.

Imagery.NAIP, September 2017 - October 2017Roads.U.S.CensusBureau,2016Names....GNIS, 1978 - 2016Hydrography.NationalHydrography Dataset,2002 - 2019Contours....NationalElevationDataset,2007 - 2009Boundaries....Multiplesources;seemetadatafile2017 - 2018PublicLandSurveySystem....BLM,2018Wetlands....FWSNationalWetlandsInventory1975



## NSN. 7 6 4 3 0 1 6 3 5 9 6 7 7 NGA REF NO. US GS X 2 4 K 3 8 5 4 6

\_\_\_\_

State Route