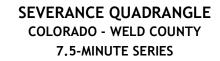
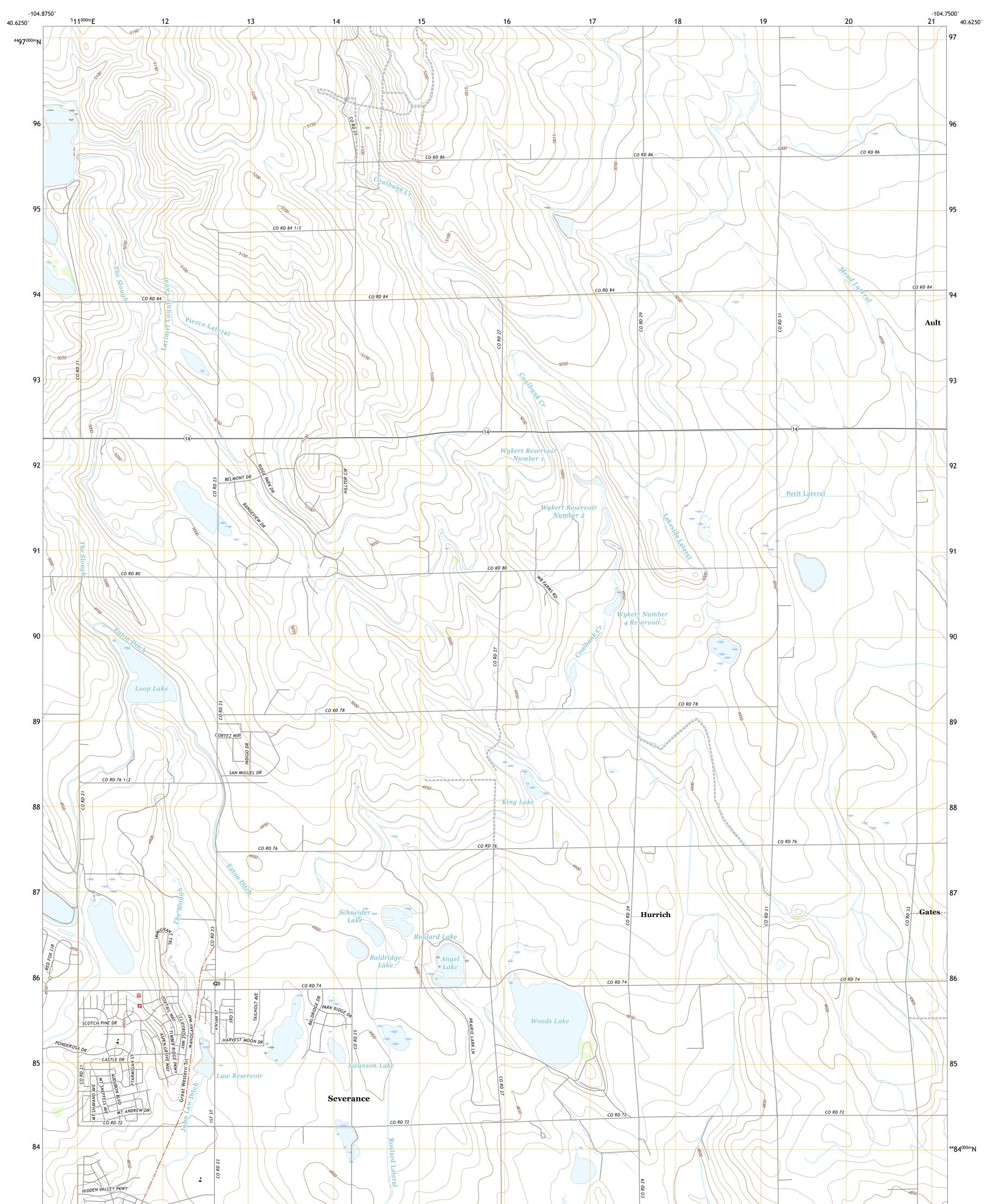



U.S. GEOLOGICAL SURVEY

The National Map US Topo







Produced by the United States Geological Survey North American Datum of 1983 (NAD83) World Geodetic System of 1984 (WGS84). Projection and 1 000-meter grid:Universal Transverse Mercator, Zone 13T This map is not a legal document. Boundaries may be generalized for this map scale. Private lands within government reservations may not be shown. Obtain permission before entering private lands.

 Imagery......NAIP, August 2017 - November 2017

 Roads......NAIP, August 2017 - November 2017

 Roads......Naioal
 U.S. Census Bureau, 2016

 Names......GNIS, 1978 - 2021

 Hydrography......National
 Hydrography Dataset, 2004 - 2020

 Contours.....National
 Elevation

 Dataset, 1998

 Boundaries......Multiple
 sources; see

 Multiple
 sources; see

 Metlands........BLM, 2021

 Wetlands.......FWS
 National

