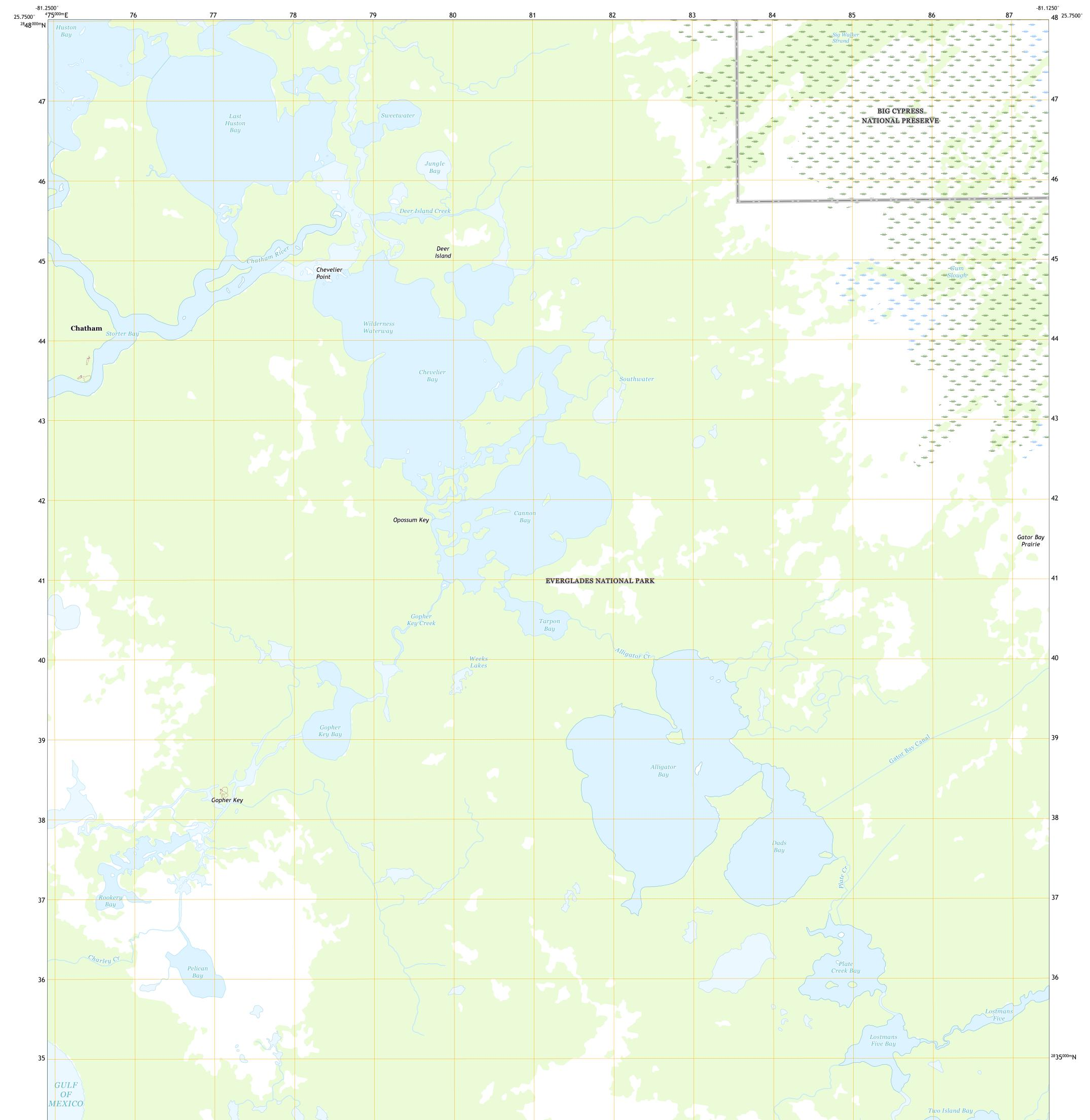



U.S. DEPARTMENT OF THE INTERIOR U.S. GEOLOGICAL SURVEY



ALLIGATOR BAY QUADRANGLE FLORIDA - MONROE COUNTY 7.5-MINUTE SERIES





Produced by the United States Geological Survey North American Datum of 1983 (NAD83) World Geodetic System of 1984 (WGS84). Projection and 1 000-meter grid:Universal Transverse Mercator, Zone 17R This map is not a legal document. Boundaries may be generalized for this map scale. Private lands within government reservations may not be shown. Obtain permission before entering private lands.

 Imagery......NAIP, August 2015 - February 2016

 Roads......U.S.
 Census

 Bureau,
 Not

 Available

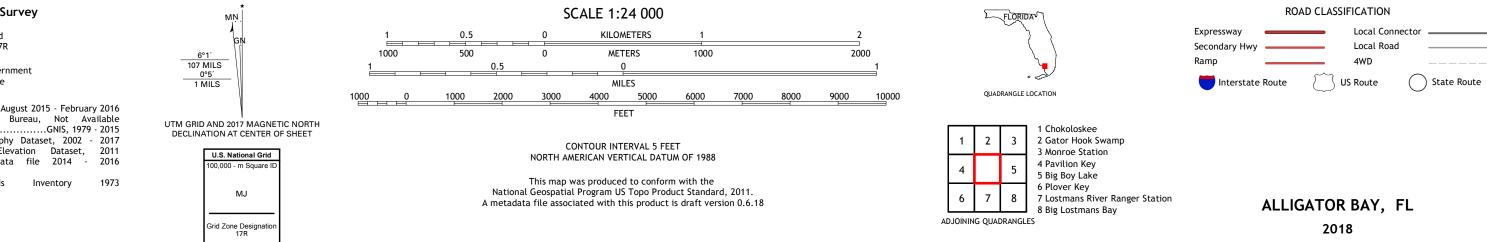
 Names......GNIS, 1979 - 2015

 Hydrography.....National
 Hydrography Dataset, 2002 - 2017

 Contours.....National
 Elevation

 Boundaries.....Multiple
 sources; see

 Metlands.....FWS
 National



NSN. 7 6 4 3 0 1 6 3 6 0 2 3 2 NGA REF NO. US GSX 2 4 K 6 3 4