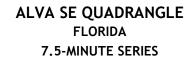
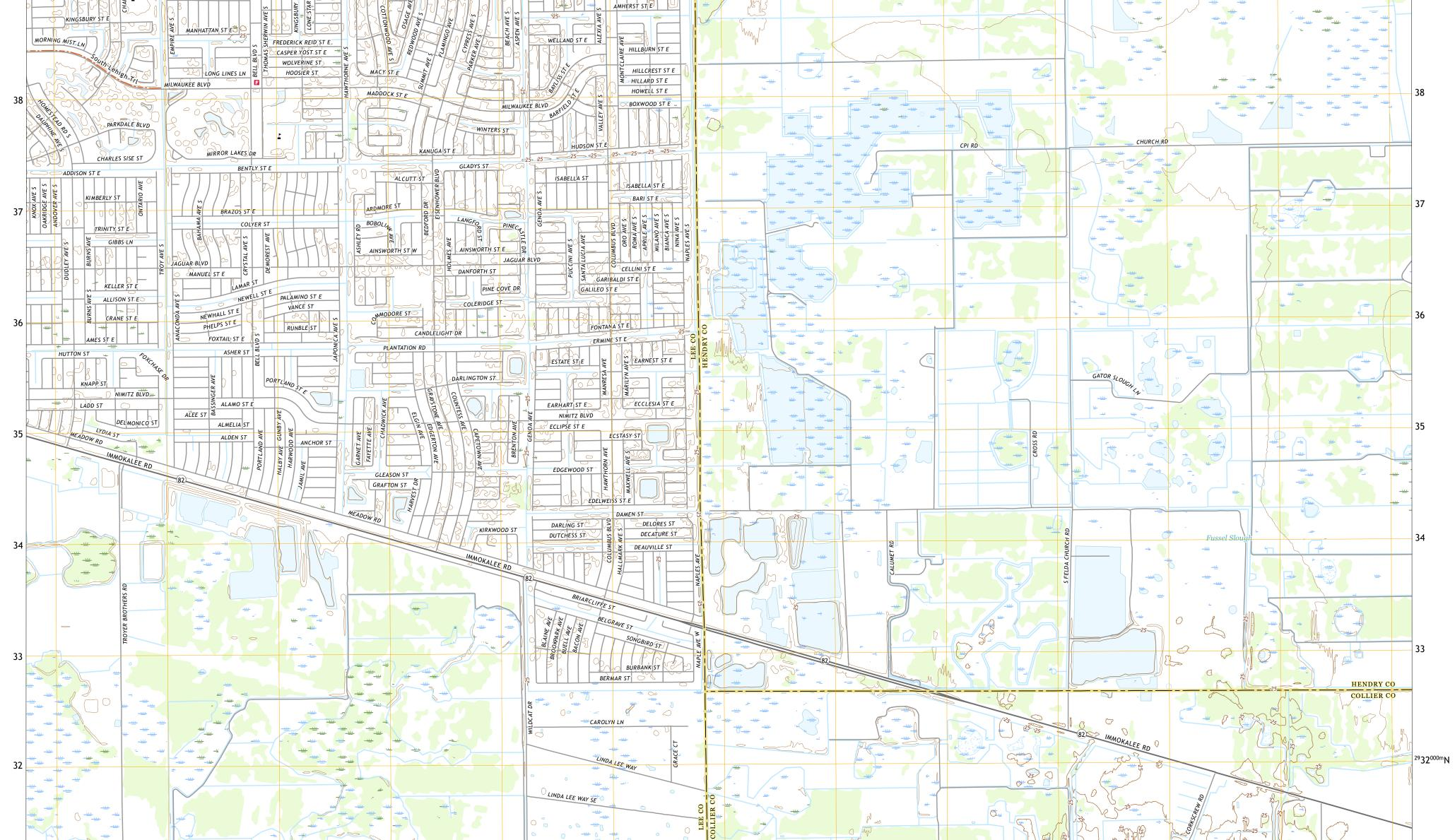



U.S. DEPARTMENT OF THE INTERIOR U.S. GEOLOGICAL SURVEY





-81.6250° 26.6250° <u>438000m</u> E	39	40	41	42	43	44	45	46	47	48	-81.5000° 49 50 2	26.6250°
²⁹ 45 ^{000m} N	255 	Э Э Э Э				6TH TER 25						
AVE OLN AVE ODD AVE	AVE AVE AVE AVE AVE AVE AVE ADWAV AVE ADWAY AVE	DAYTON AN NNN AVE DON AVE MICHAEL A JAMES AV RALD AVE				STH TER						
E 51H J GREENWOG	8TH / LAKE MAPLE MAPLE AVE HIN AVE HINGTON VASHINGTON		E 5TH ST 25			Camaly Camaly						
44	NORTH	0 (25) 25					2					
	E 4TH ST	E GREENS BLVD	RT AVE SON AVE SON AVE CS SON AVE	25, 25, 25, 25, 25, 25, 25, 25, 25, 25,	HOORE AVE	3RD-TER		<u> </u>		₩ ₩ ₩ ₩		
5 ²		25 25 25 25 25 25 25 25 25 25 25 25 25 2		AN AVE		3RD PL				** -		
		the Hourwood	25 25 25 25 25 25 25 25 25 25		IS AVE	ZND TER ZND PL	∑	······································	(" +			
43	25-25-25, 84 BA	DOS ENCLEWOOD AVE COUNTRY CLUB PKWY CANALICE	E 2ND ST 7 22 23 23 20 20 20 20 20 20 20 20 20 20 20 20 20	C AVE		15T TER		· · · · · · · · · · · · · · · · · · ·				
Faith Lutheran Church Rose Garden Cem		CANAL ST D CI/R	25) 52 25) 52 25 25 25 25 25 25 25 25 25									
		SCENIC'ST GRAHAM CIR 25 PORTER ST E		Charles C				RD				
42 42		SPAULDING ST E		RACHELSTE						·····································	<u><u> </u></u>	
SHADYSID 25		4 12 23 225-25 235 25 25 25 25 25 25 25 25 25 2	ANTHONY IST E ANDERSON ST'E	25	RAVENSWOOD ST E	2 - 2			¥			
PARKSIDE ST		SUNRIS		RAMBLER ST E	RAMUS ST E	~25. ~25~ ~25~						
LIST.		BECKLE	BINKLEY ST E 25- 25- 25- 25- 25- 25- 25- 25- 25- 25-		AVE S BLVD S AVE S VE S				· · · · · · · · · · · · · · · · · · ·			
	VICTORIA A	BELL BLV		OD RANDLETREE ST E	ARCISSU COLUMBI NASHVILI NAPLES	0					41	
Carbo Range Cire		CADIS ST E 25	ALCALDE ST E 25 BUTLER ST E 25	C C C C C C C C C C C C C C C C C C C	5 CHERRY ST'E			. A	+			
		CALUMET ST E		TOWNDE A	CLAREMONT ST E					<u> </u>		
40 <i>CATTANEE</i>	CANE ST CAMILLA ST CARDINAL ST	CAMPBELL ST E		ING ST E	25	<u> </u>					40	
	CLANCY ST-E	E O CHEZY ST (E)	AR BELLS		CO ST E				· · · · · · · · · · · · · · · · · · ·	<u>*</u>		
	CHAMBERS ST	GRANT BLVD	QA GREGORY HICKING WES	CHIEFLAND ST E								
		CHEMSTRAND ST E	GREEN S. GRE		JAMINGS ST E		1					
39		THEODORE VAIL ST E	STERLING ST ES KELLOGG-ST-E		AMHERST ST (E)		75				39	





Produced by the United States Geological Survey North American Datum of 1983 (NAD83) World Geodetic System of 1984 (WGS84). Projection and 1 000-meter grid:Universal Transverse Mercator, Zone 17R This map is not a legal document. Boundaries may be generalized for this map scale. Private lands within government reservations may not be shown. Obtain permission before entering private lands.

......NAIP, November 2019 U.S. Census Bureau, 2016GNIS, 1979 - 2019 Imagery.... Roads..... Names....

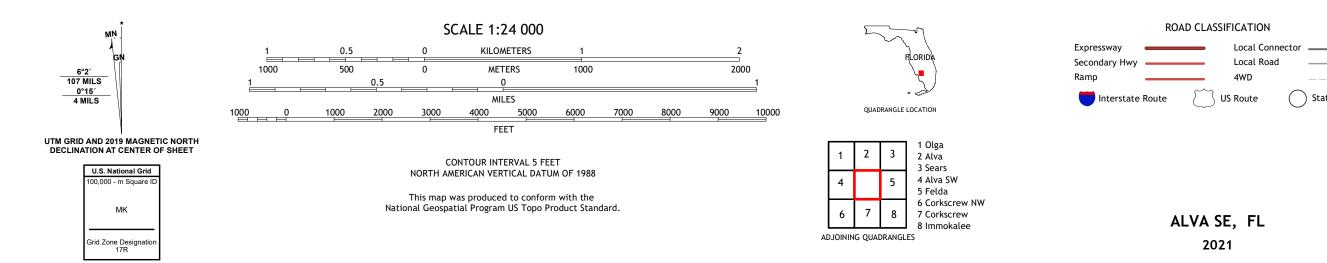
 National
 Hydrography
 Dataset, 1899 - 2019

 Contours
 National
 Elevation
 Dataset, 2019

 Boundaries
 Multiple
 sources; see
 metadata
 file
 2018 - 2019

 Public
 Land
 Survey
 System
 BLM, 2020

 Wetlands
 FWS
 National
 Wetlands
 Inventory
 2002 - 2010



NSN. 7643016360237 NGA REF NO. US GS X 24 K 790

State Route