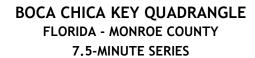

Science for a changing world









Produced by the United States Geological Survey North American Datum of 1983 (NAD83) World Geodetic System of 1984 (WGS84). Projection and 1 000-meter grid:Universal Transverse Mercator, Zone 17R This map is not a legal document. Boundaries may be generalized for this map scale. Private lands within government reservations may not be shown. Obtain permission before entering private lands.

 Imagery......NAIP, November 2019

 Roads......U.S. Census Bureau, 2016

 Names......GNIS, 1979 - 2020

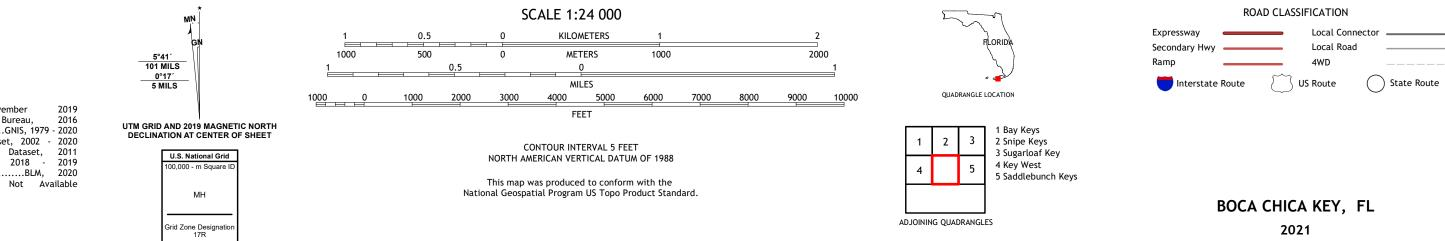
 Hydrography.....National Hydrography Dataset, 2002 - 2020

 Contours.....National Elevation Dataset, 2011

 Boundaries......Multiple sources; see metadata file 2018 - 2019

 Public Land Survey System......BLM, 2020

 Wetlands......FWS National Wetlands Inventory Not Available



NSN. 7 6 4 3 0 1 6 3 6 0 3 1 2 NGA REF NO. US GS X 2 4 K 4 6 5 2