


01

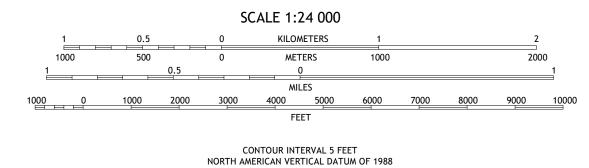
26.8750°

 $\textbf{-82.0000}^{\circ}$ 

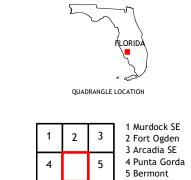


Grid Zone Designation

05



This map was produced to conform with the National Geospatial Program US Topo Product Standard.



ADJOINING QUADRANGLES

6 Punta Gorda SE 7 Gilchrist

8 Tuckers Corner

10

09



11

12

<sup>4</sup>13<sup>000m</sup>E -81.8750° 26.8750°