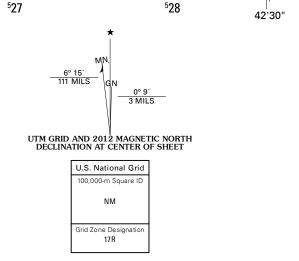



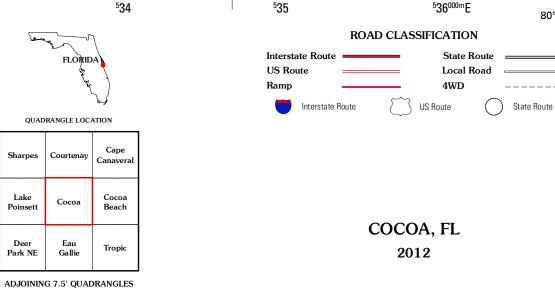
Produced by the United States Geological Survey North American Datum of 1983 (NAD83) World Geodetic System of 1984 (WGS84). Projection and 1 000-meter grid: Universal Transverse Mercator, Zone 17R 10 000-foot ticks: Florida Coordinate System of 1983 (east zone)

80°45'

Imagery	NAIP, May 2010
	©2006-2011 TomTom
Names	GNIS, 2011
Hydrography	National Hydrography Dataset, 2010
Contours	National Elevation Dataset, 2012
Boundaries	Census, IBWC, IBC, USGS, 1972 - 2010







80°37'30"
