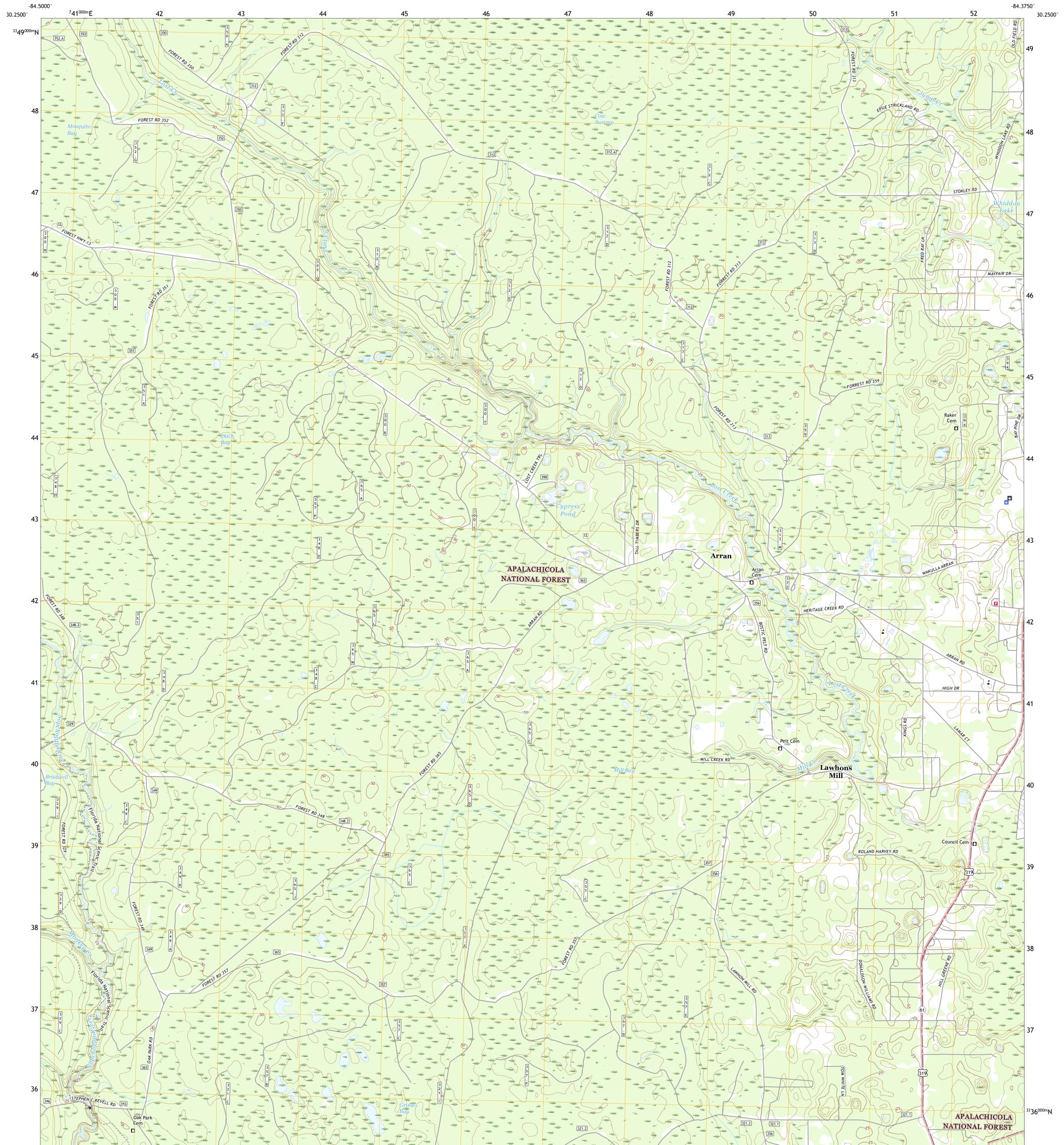


## U.S. DEPARTMENT OF THE INTERIOR U.S. GEOLOGICAL SURVEY



UTSIST STRUCT


CRAWFORDVILLE WEST QUADRANGLE FLORIDA - WAKULLA COUNTY 7.5-MINUTE SERIES

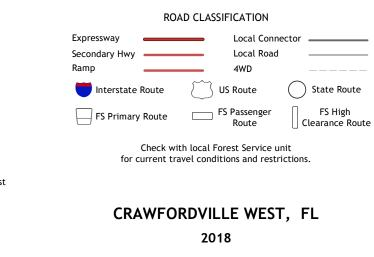




**Produced by the United States Geological Survey** North American Datum of 1983 (NAD83) World Geodetic System of 1984 (WGS84). Projection and 1 000-meter grid:Universal Transverse Mercator, Zone 16R This map is not a legal document. Boundaries may be generalized for this map scale. Private lands within government reservations may not be shown. Obtain permission before entering private lands.

.....NAIP, October 2015 - January 2016 Imagery..... Roads.....  4°34′ 81 MILS





## NSN. 7643016360422 NGA REF NO. US GS X 24 K 10636