


76

26.3750°

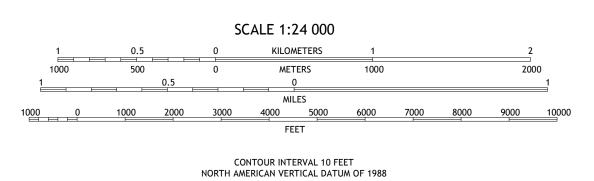
-81.2500°



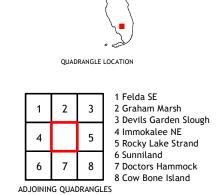
Grid Zone Designation

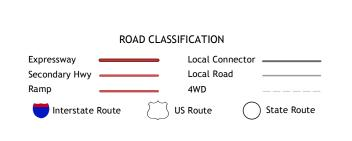
79

80



This map was produced to conform with the National Geospatial Program US Topo Product Standard, 2011. A metadata file associated with this product is draft version 0.6.18





⁴87^{000m}E

-81.1250° 26.3750°