

Produced by the United States Geological Survey North American Datum of 1983 (NAD83) World Geodetic System of 1984 (WGS84). Projection and 1 000-meter grid:Universal Transverse Mercator, Zone 17R This map is not a legal document. Boundaries may be generalized for this map scale. Private lands within government reservations may not be shown. Obtain permission before entering private lands. Imagery.... Roads..... Names..... Hydrography..... Contours....


..FWS National Wetlands Inventory Not Available

Boundaries....

Wetlands....

24.8750°

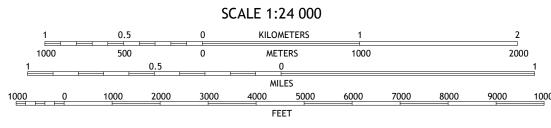
-81.1250°



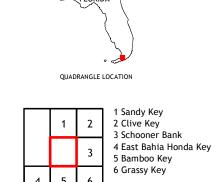
Grid Zone Designation

91

92



93



ADJOINING QUADRANGLES

97



⁴99^{000m}E



-81.0000° 24.8750°