





This map was produced to conform with the National Geospatial Program US Topo Product Standard, 2011.

A metadata file associated with this product is draft version 0.6.18

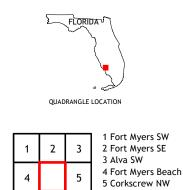


26.3750°

-81.8750°



Grid Zone Designati 17R



ADJOINING QUADRANGLES

6 Bonita Springs 7 Corkscrew SW



26.5000°