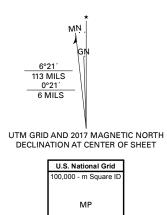
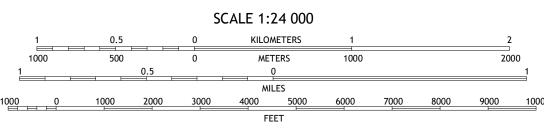





Produced by the United States Geological Survey North American Datum of 1983 (NAD83) World Geodetic System of 1984 (WGS84). Projection and 1 000-meter grid:Universal Transverse Mercator, Zone 17R This map is not a legal document. Boundaries may be generalized for this map scale. Private lands within government reservations may not be shown. Obtain permission before entering private lands. Imagery..... Roads...... Names..... ..................NAIP, October 2015 - January 2016 ...... U.S. Census Bureau, 2016 ................GNIS, 1979 - 2018 



Grid Zone Designation





Secondary Hwy —

Interstate Route

Ramp

ROAD CLASSIFICATION

US Route

Local Road

4WD

FLORIDA