
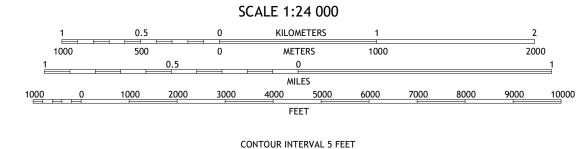


-82.0000°



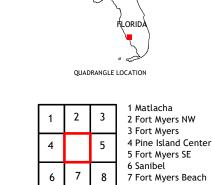
Grid Zone Designal 17R



NORTH AMERICAN VERTICAL DATUM OF 1988

This map was produced to conform with the

National Geospatial Program US Topo Product Standard.



ADJOINING QUADRANGLES

8 Estero



FORT MYERS SW, FL

2021