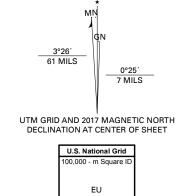


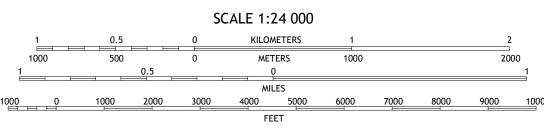


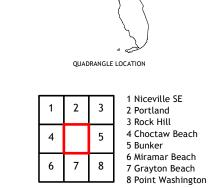
Produced by the United States Geological Survey

North American Datum of 1983 (NAD83) World Geodetic System of 1984 (WGS84). Projection and 1 000-meter grid:Universal Transverse Mercator, Zone 16R



Grid Zone Designation 16R





ADJOINING QUADRANGLES

FLORIDA

