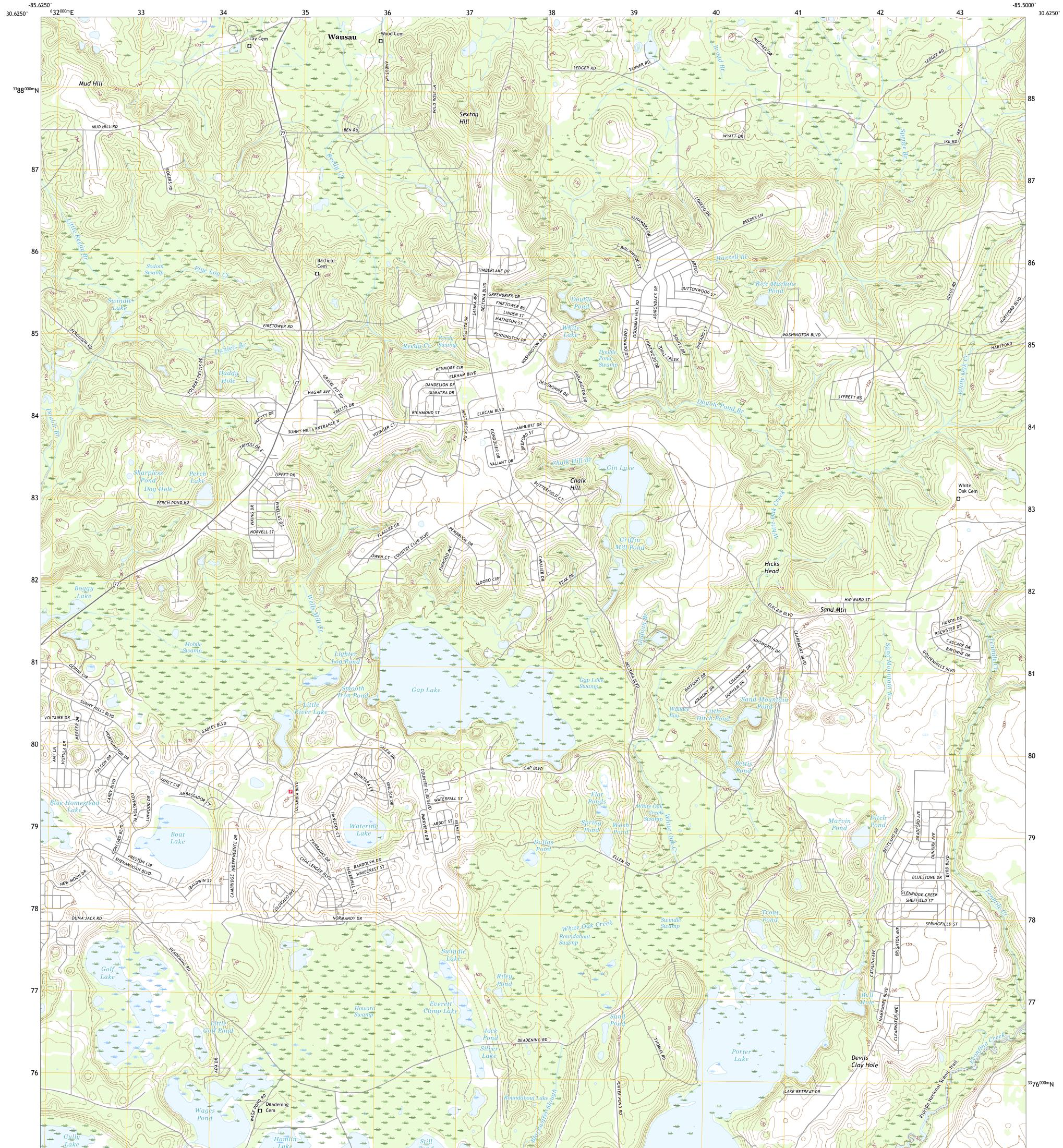
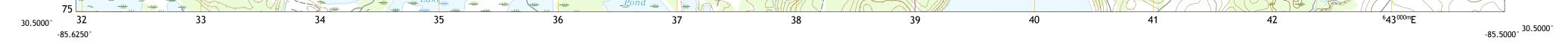


U.S. DEPARTMENT OF THE INTERIOR U.S. GEOLOGICAL SURVEY



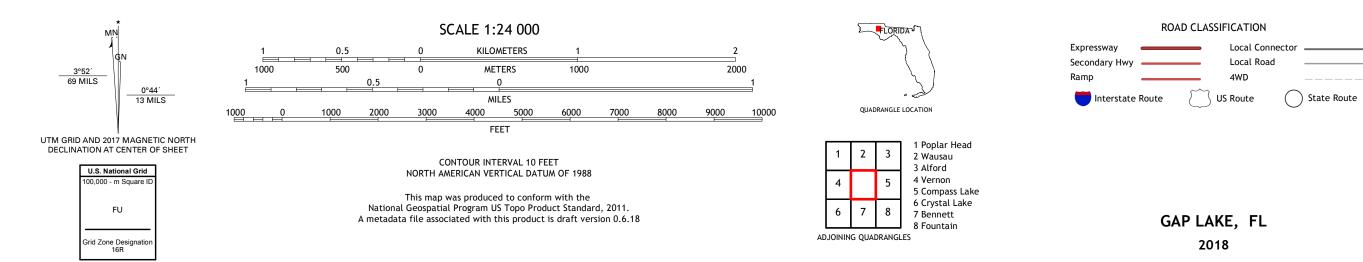
GAP LAKE QUADRANGLE FLORIDA - WASHINGTON COUNTY 7.5-MINUTE SERIES





Produced by the United States Geological Survey North American Datum of 1983 (NAD83) World Geodetic System of 1984 (WGS84). Projection and 1 000-meter grid:Universal Transverse Mercator, Zone 16R This map is not a legal document. Boundaries may be generalized for this map scale. Private lands within government reservations may not be shown. Obtain permission before entering private lands.

Imagery......NAIP, October 2015 - January 2016 Roads.......NAIP, October 2015 - January 2016 Names.......GNIS, 1979 - 2016 Hydrography......GNIS, 1979 - 2016 Contours.....National Hydrography Dataset, 2002 - 2016 Contours.....National Elevation Dataset, 2009 - 2011 Boundaries......Multiple sources; see metadata file 2014 - 2016 Public Land Survey System......BLM, 2017 Wetlands......BLM, 2017



NSN. 7643016360588 NGA REF NO. US GS X 24 K 16763

_