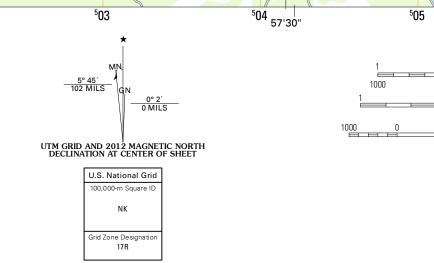

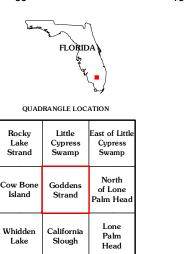


Produced by the United States Geological Survey North American Datum of 1983 (NAD83) World Geodetic System of 1984 (WGS84). Projection and 1 000-meter grid: Universal Transverse Mercator, Zone 17R 10 000-foot ticks: Florida Coordinate System of 1983 (east zone)

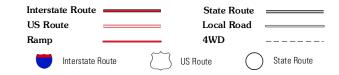
Imagery.....NAIP, June 2010 Roads.....©2006-2011 TomTom Names.....GNIS, 2011 Hydrography....National Hydrography Dataset, 2010 Contours....National Elevation Dataset, 1999 Boundaries.....Census, IBWC, IBC, USGS, 1972 - 2010







ROAD CLASSIFICATION



GODDENS STRAND, FL 2012

ADJOINING 7.5' QUADRANGLES