


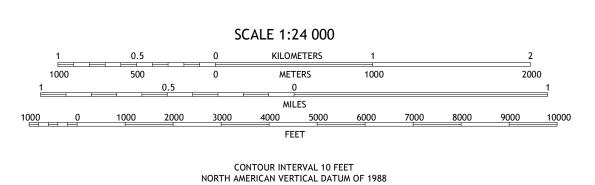
40

-84.5000°

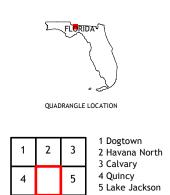
 30.5000°



Grid Zone Designatio 16R



This map was produced to conform with the National Geospatial Program US Topo Product Standard, 2011. A metadata file associated with this product is draft version 0.6.18



7 8 6 Lake Talquin 7 Midway

ADJOINING QUADRANGLES

8 Tallahassee



⁷51^{000m}E

-84.3750° 30.5000°