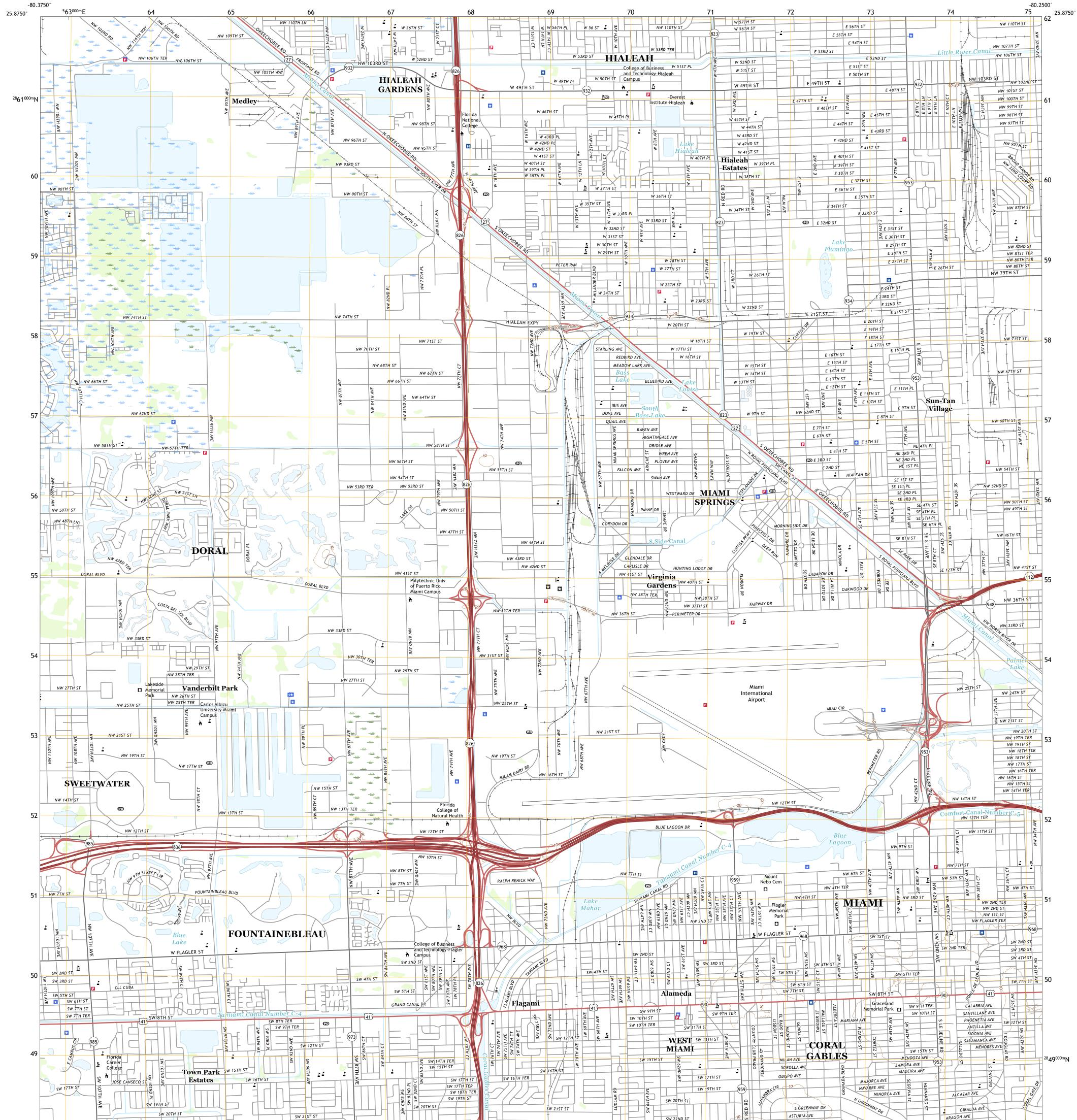

The National Map US Topo

HIALEAH QUADRANGLE FLORIDA - MIAMI-DADE COUNTY 7.5-MINUTE SERIES





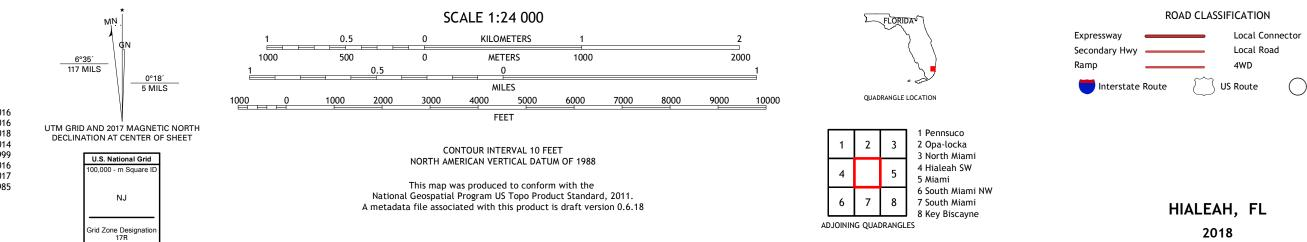
Produced by the United States Geological Survey North American Datum of 1983 (NAD83) World Geodetic System of 1984 (WGS84). Projection and 1 000-meter grid:Universal Transverse Mercator, Zone 17R This map is not a legal document. Boundaries may be generalized for this map scale. Private lands within government reservations may not be shown. Obtain permission before entering private lands.

Science for a changing world

U.S. DEPARTMENT OF THE INTERIOR

U.S. GEOLOGICAL SURVEY

...NAIP, November 2015 - February 2016 Imagery... U.S. Census Bureau,GNIS, 1979 -Roads. 2016 - 2018 Names... Hydrography..... ..National Hydrography Dataset, 2005 2014National Elevation Dataset,Multiple sources; see metadata file 2014 Contours.. 1999 2016 Boundaries.... ...BLM, 2017 1985





State Route