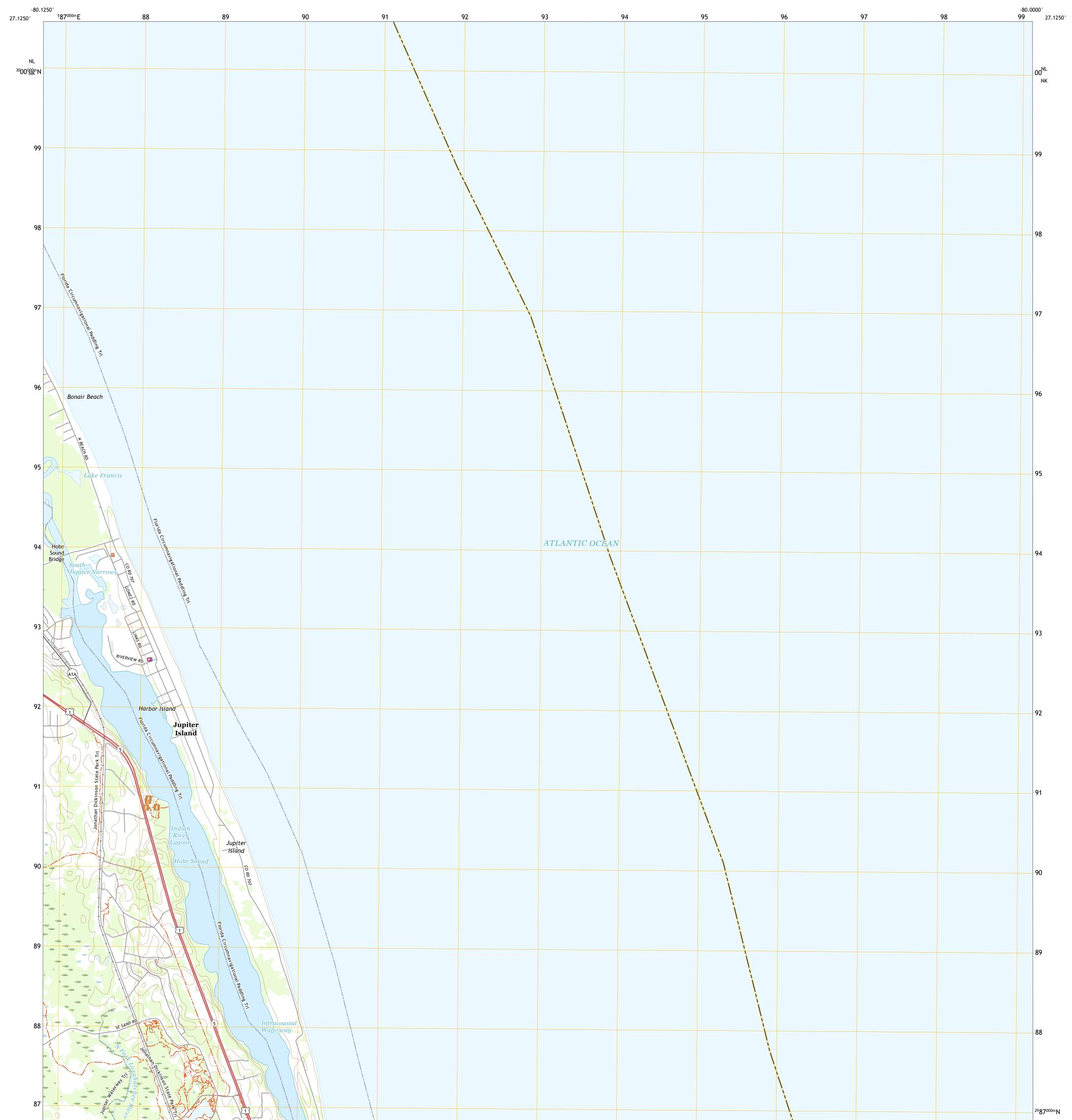





HOBE SOUND QUADRANGLE FLORIDA - MARTIN COUNTY 7.5-MINUTE SERIES





Produced by the United States Geological Survey North American Datum of 1983 (NAD83) World Geodetic System of 1984 (WGS84). Projection and 1 000-meter grid:Universal Transverse Mercator, Zone 17R This map is not a legal document. Boundaries may be generalized for this map scale. Private lands within government reservations may not be shown. Obtain permission before entering private lands.

 Imagery......NAIP, December 2019

 Roads......NAIP, December 2019

 Roads......Naional U.S. Census Bureau, 2016

 Names......GNIS, 1979 - 2020

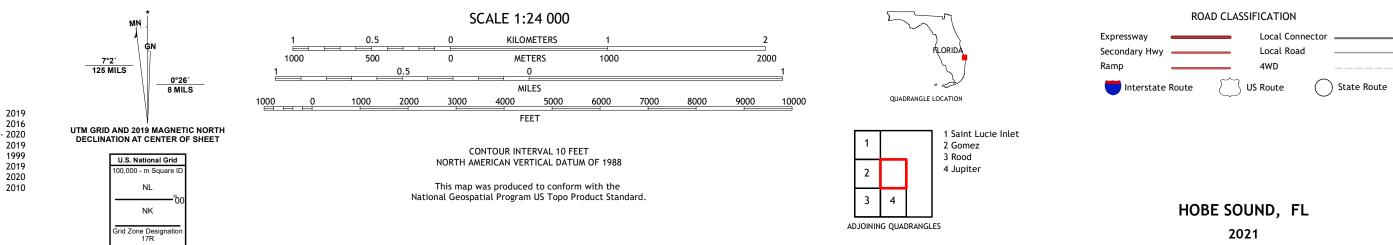
 Hydrography......Rational Hydrography Dataset, 1899 - 2019

 Contours......National Elevation Dataset, 1999

 Boundaries......Multiple sources; see metadata file 2018 - 2019

 Public Land Survey System.......BLM, 2020

 Wetlands......FWS National Wetlands Inventory 2007 - 2010



NSN. 7643016360651 NGA REF NO. US GS X 24 K 20599