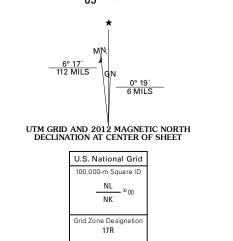
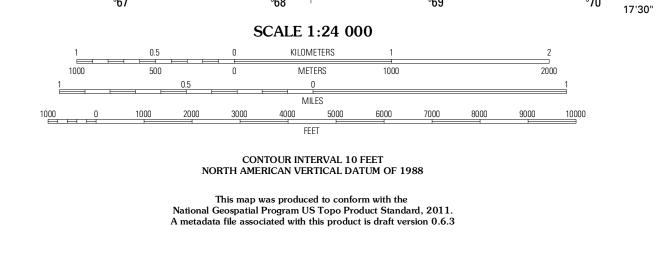



Produced by the United States Geological Survey North American Datum of 1983 (NAD83) World Geodetic System of 1984 (WGS84). Projection and 1 000-meter grid: Universal Transverse Mercator, Zone 17R 10 000-foot ticks: Florida Coordinate System of 1983 (east 2000) zone)

Imagery	NAIP, May 2010 - June 2010
Roads	©2006-2011 TomTom
Names	GNIS, 2011
Hydrography	National Hydrography Dataset, 2010
Contours	National Elevation Dataset, 1999
Boundaries	Census, IBWC, IBC, USGS, 1972 - 2010







State Route

____.

State Route

Local Road 🛛 🔤

4WD

US Route