
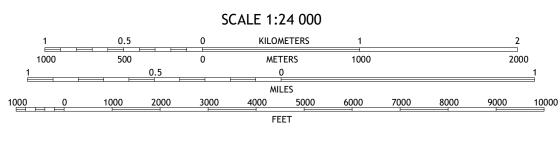
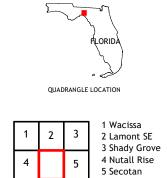


Produced by the United States Geological Survey
North American Datum of 1983 (NAD83)
World Geodetic System of 1984 (WGS84). Projection and
1 000-meter grid:Universal Transverse Mercator, Zone 17R



Grid Zone Designation





ADJOINING QUADRANGLES

7 8 6 Snipe Island 7 Manlin Hammock 8 Hampton Springs

