

23

ROAD CLASSIFICATION

22

..FWS National Wetlands Inventory Not Available

15

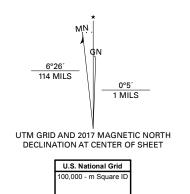
14

13

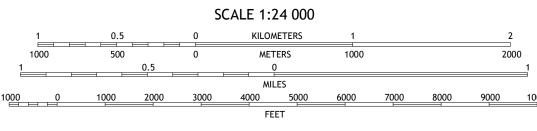
Wetlands...

26.8750°

-80.8750°



Grid Zone Designation

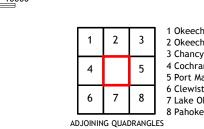


CONTOURS NOT PRESENT BECAUSE AVAILABLE ELEVATION DATA DO NOT MEET ACCURACY REQUIREMENTS

This map was produced to conform with the National Geospatial Program US Topo Product Standard, 2011. A metadata file associated with this product is draft version 0.6.18

19

20



21

<sup>29</sup>73<sup>000m</sup>N

-80.7500° 26.8750°

<sup>5</sup>24<sup>000m</sup>E