
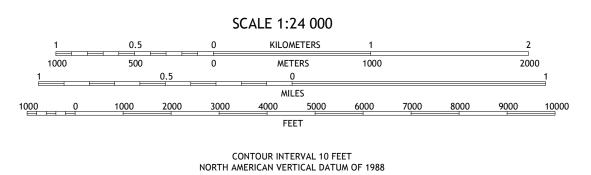


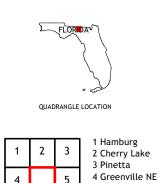
-83.5000°



Grid Zone Designation



This map was produced to conform with the National Geospatial Program US Topo Product Standard, 2011. A metadata file associated with this product is draft version 0.6.18



5 Lee
6 Greenville SE
7 8 7 Madison SW
8 Madison SE

ADJOINING QUADRANGLES

