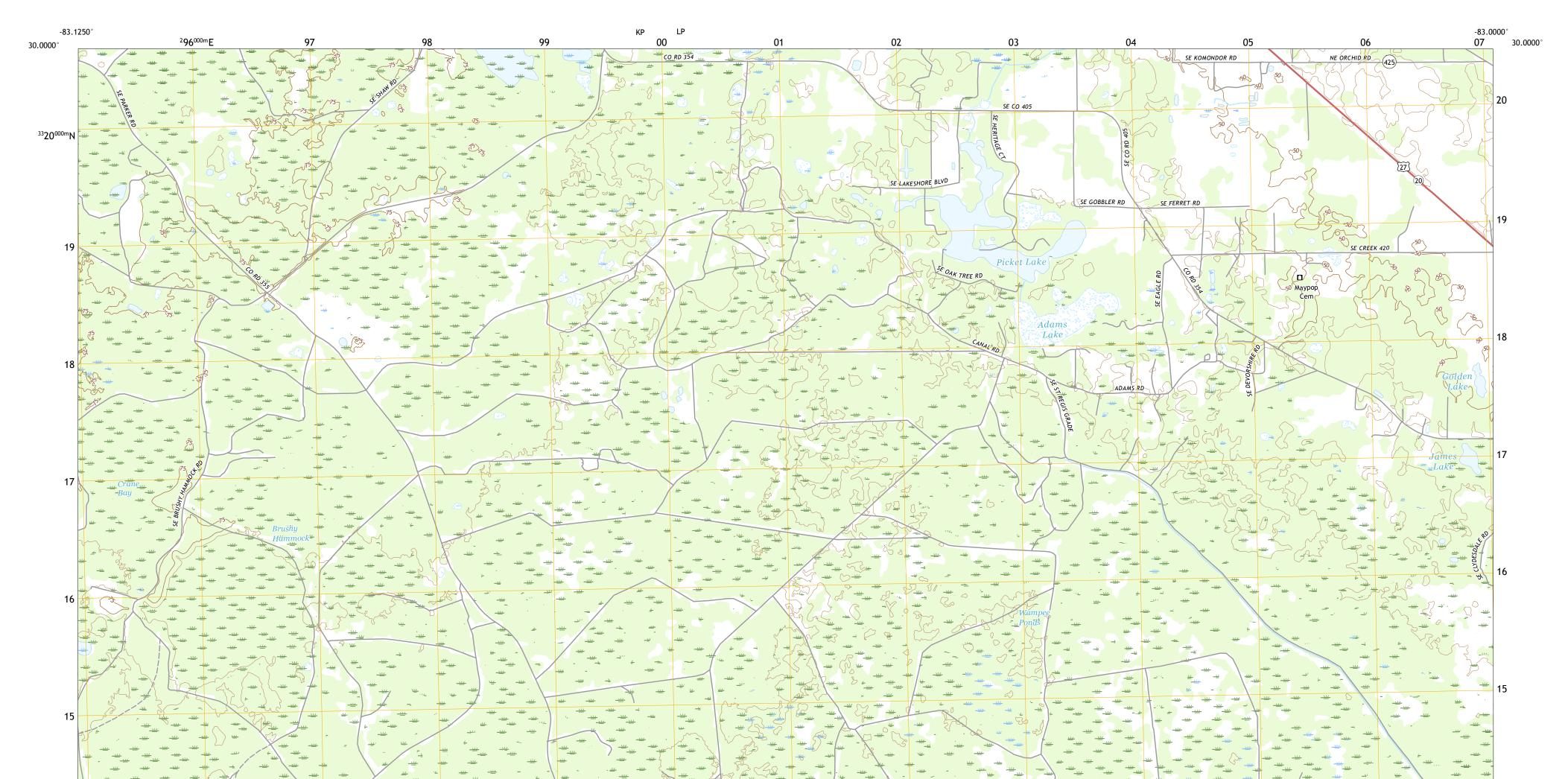
Science for a changing world

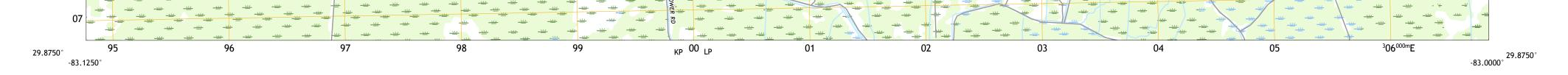
U.S. DEPARTMENT OF THE INTERIOR U.S. GEOLOGICAL SURVEY



MALLORY SWAMP NE QUADRANGLE FLORIDA - LAFAYETTE COUNTY 7.5-MINUTE SERIES



09	
08	A A A A A A A A A A A A A A A A A A A
	A Popping a series and



Produced by the United States Geological Survey North American Datum of 1983 (NAD83) World Geodetic System of 1984 (WGS84). Projection and 1 000-meter grid:Universal Transverse Mercator, Zone 17R This map is not a legal document. Boundaries may be generalized for this map scale. Private lands within government reservations may not be shown. Obtain permission before entering private lands.

 Imagery......NAIP, October 2015 - January 2016

 Roads......U.S.
 Bureau, 2016

 Names......GNIS, 1979 - 2016

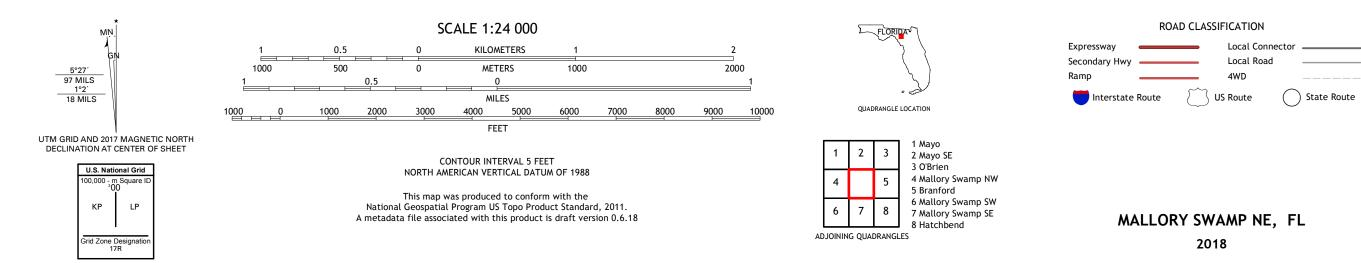
 Hydrography.....National Hydrography Dataset, 2002 - 2017

 Contours.....National Elevation Dataset, 2011 - 2016

 Boundaries.....Multiple sources; see metadata file 2014 - 2016

 Public Land Survey System......BLM, 2017

 Wetlands......FWS National Wetlands Inventory 1983 - 1984



NSN. 7 6 4 3 0 1 6 3 6 0 8 2 1 NGA REF NO. US GS X 2 4 K 2 7 3 4 2