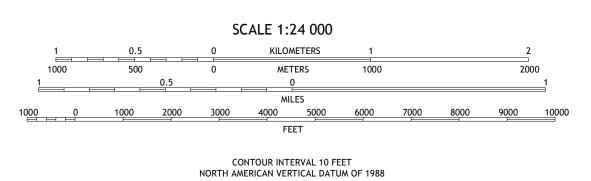
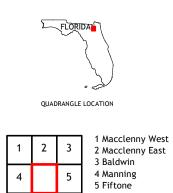


Grid Zone Designation



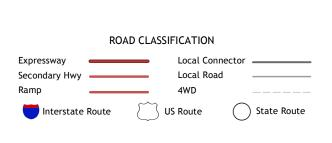
This map was produced to conform with the National Geospatial Program US Topo Product Standard, 2011. A metadata file associated with this product is draft version 0.6.18



ADJOINING QUADRANGLES

6 Raiford

7 Lawtey 8 Middleburg SW





30.2500°