

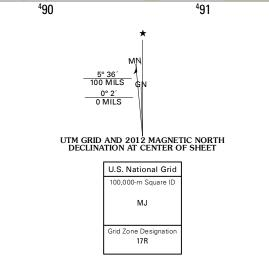
Produced by the United States Geological Survey North American Datum of 1983 (NAD83) World Geodetic System of 1984 (WGS84). Projection and 1 000-meter grid: Universal Transverse Mercator, Zone 17R 10 000-foot ticks: Florida Coordinate System of 1983 (east zone) zone)

⁴88


81°07'30"

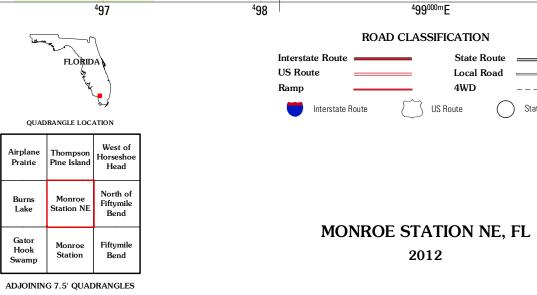
620 000 FEET

.....NAIP, October 2010©2006-2011 TomTomGNIS, 2011 Imagery. Roads.... Names..... Hydrography.... Contours..... Boundaries.....National Hydrography Dataset, 2010National Elevation Dataset, 2012Census, IBWC, IBC, USGS, 1972 - 2010



5'





25°52'30" 81°00'

499000mE

State Route

State Route

Local Road

4WD