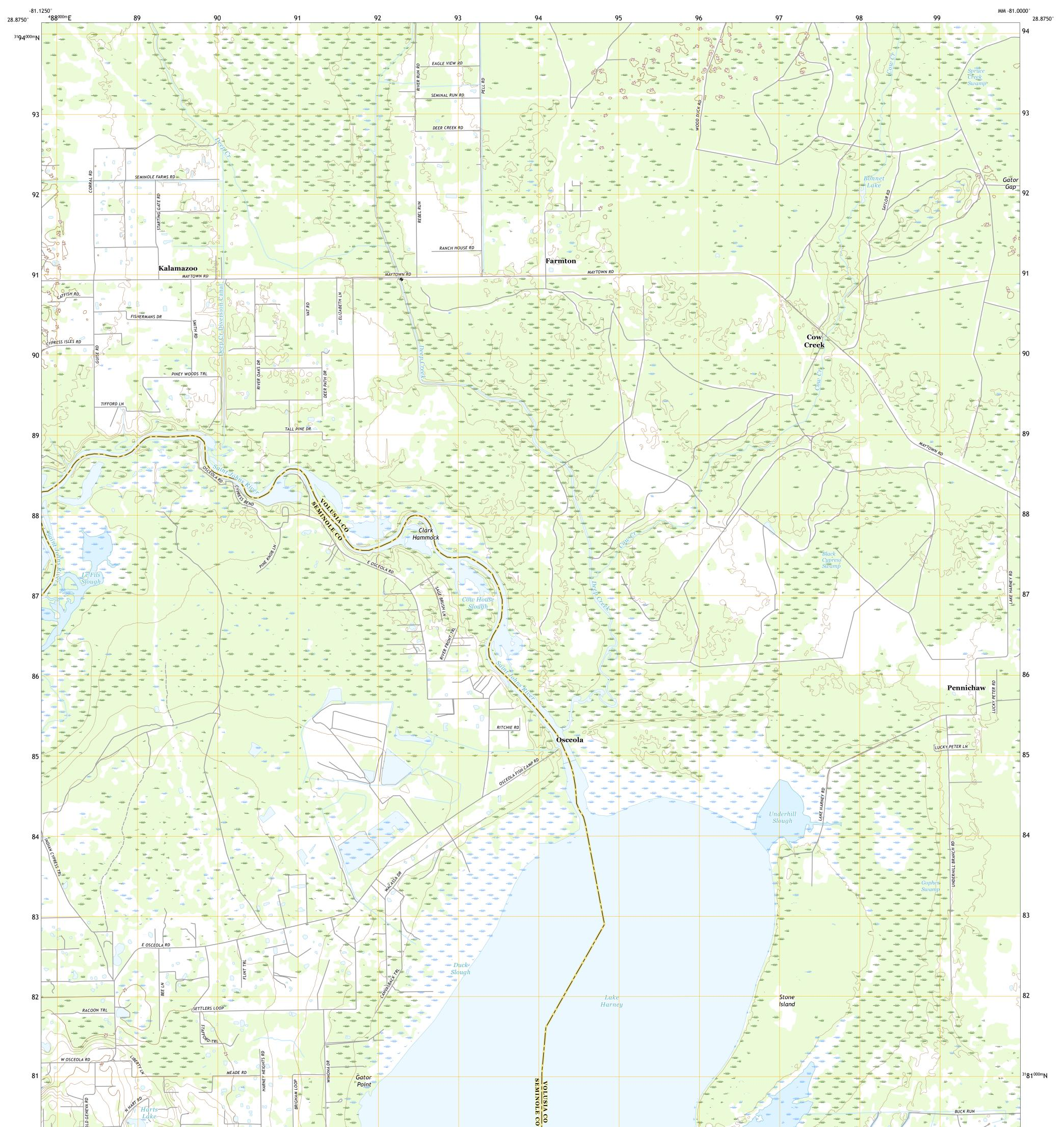



U.S. DEPARTMENT OF THE INTERIOR U.S. GEOLOGICAL SURVEY



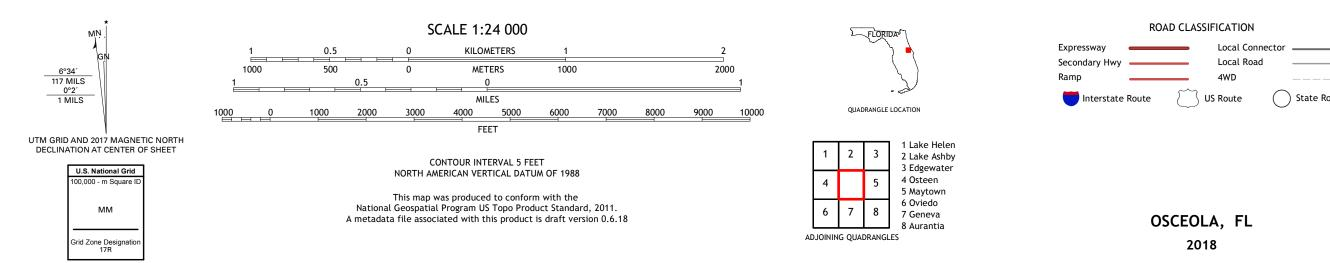
OSCEOLA QUADRANGLE FLORIDA 7.5-MINUTE SERIES





Produced by the United States Geological Survey North American Datum of 1983 (NAD83) World Geodetic System of 1984 (WGS84). Projection and 1 000-meter grid:Universal Transverse Mercator, Zone 17R This map is not a legal document. Boundaries may be generalized for this map scale. Private lands within government reservations may not be shown. Obtain permission before entering private lands.

Imagery......NAIP, August 2015 - February 2016 Roads......U.S. Census Bureau, 2016 Names......GNIS, 1979 - 2015 Hydrography......GNIS, 1979 - 2015 Contours.....National Hydrography Dataset, 2003 Contours.....National Elevation Dataset, 2009 - 2012 Boundaries.....Multiple sources; see metadata file 2014 - 2016 Public Land Survey System......BLM, 2017 Wetlands......FWS National Wetlands Inventory 1984 - 2010



NSN. 7643016360952 NGA REF NO. USGSX24K33530

State Route